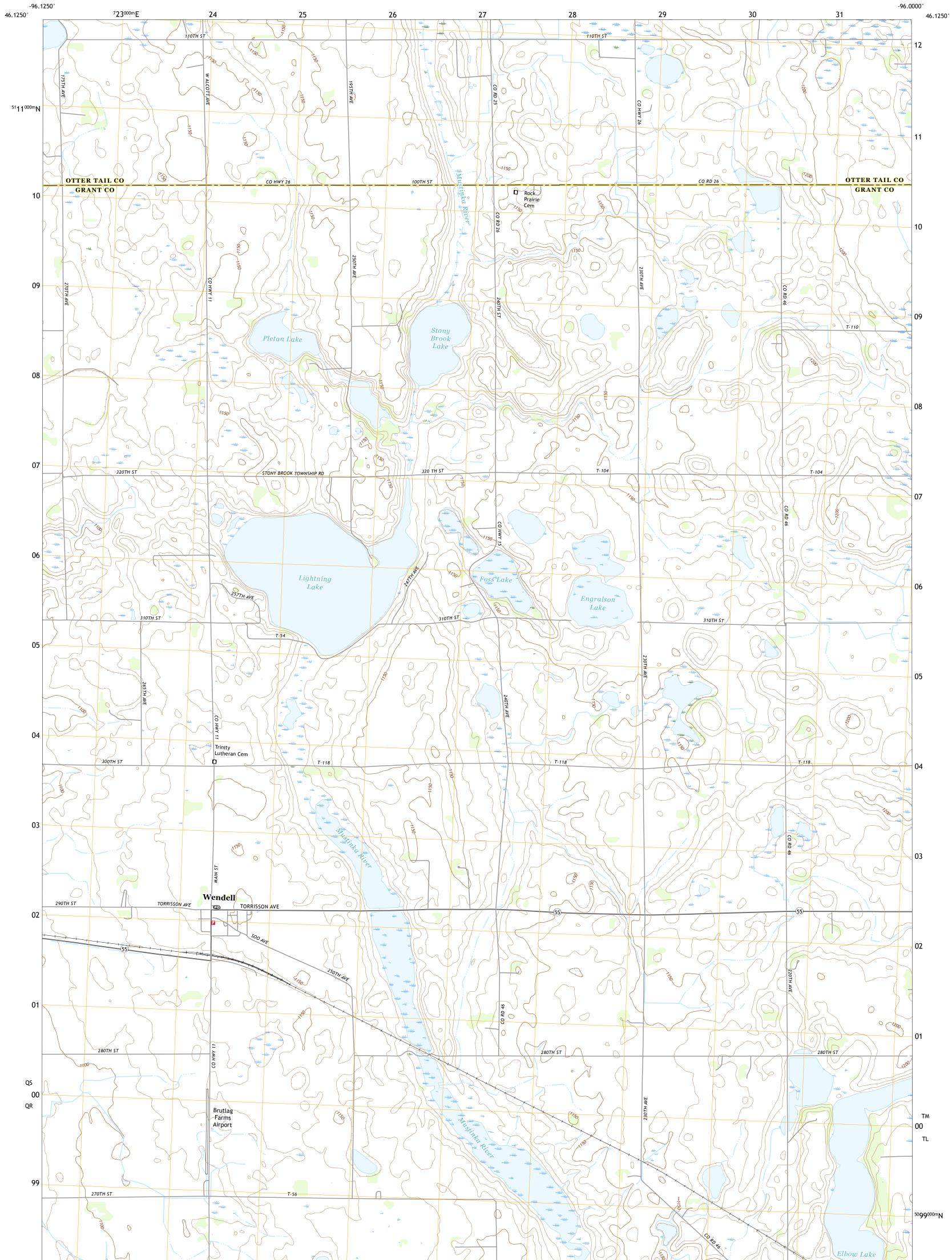
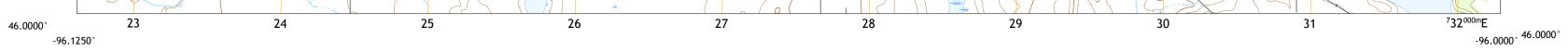


## U.S. DEPARTMENT OF THE INTERIOR U.S. GEOLOGICAL SURVEY



WENDELL QUADRANGLE MINNESOTA 7.5-MINUTE SERIES





Produced by the United States Geological Survey North American Datum of 1983 (NAD83) World Geodetic System of 1984 (WGS84). Projection and 1 000-meter grid:Universal Transverse Mercator, Zone 14T This map is not a legal document. Boundaries may be generalized for this map scale. Private lands within government reservations may not be shown. Obtain permission before entering private lands.

 Imagery......NAIP, July 2017 - November 2017

 Roads......U.S.
 Census
 Bureau,
 2016

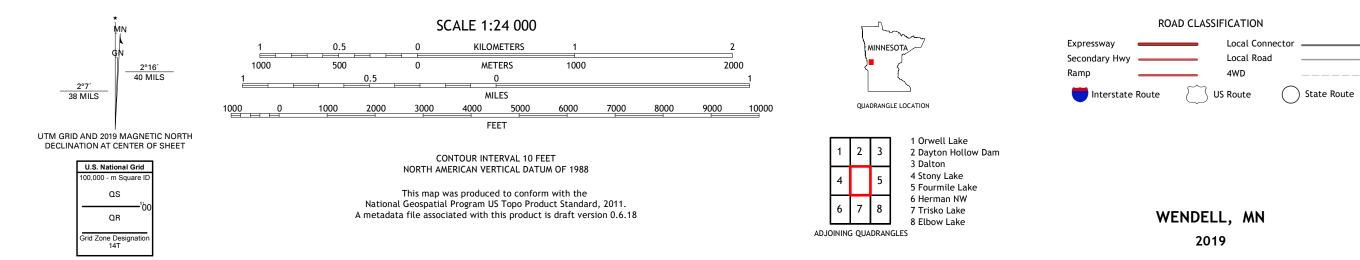
 Names......GNIS, 1980 - 2019

 Hydrography.....National Hydrography Dataset,
 2003 - 2018

 Contours.....National Elevation Dataset,
 2017 - 2018

 Boundaries.....Multiple sources;
 see metadata file
 2017 - 2018

 Public Land Survey System......FWS National Wetlands
 Inventory
 1982 - 1984



## NSN. 7 6 4 3 0 1 6 3 7 3 5 2 9 NGA REF NO. US GS X 2 4 K 4 8 0 8 8