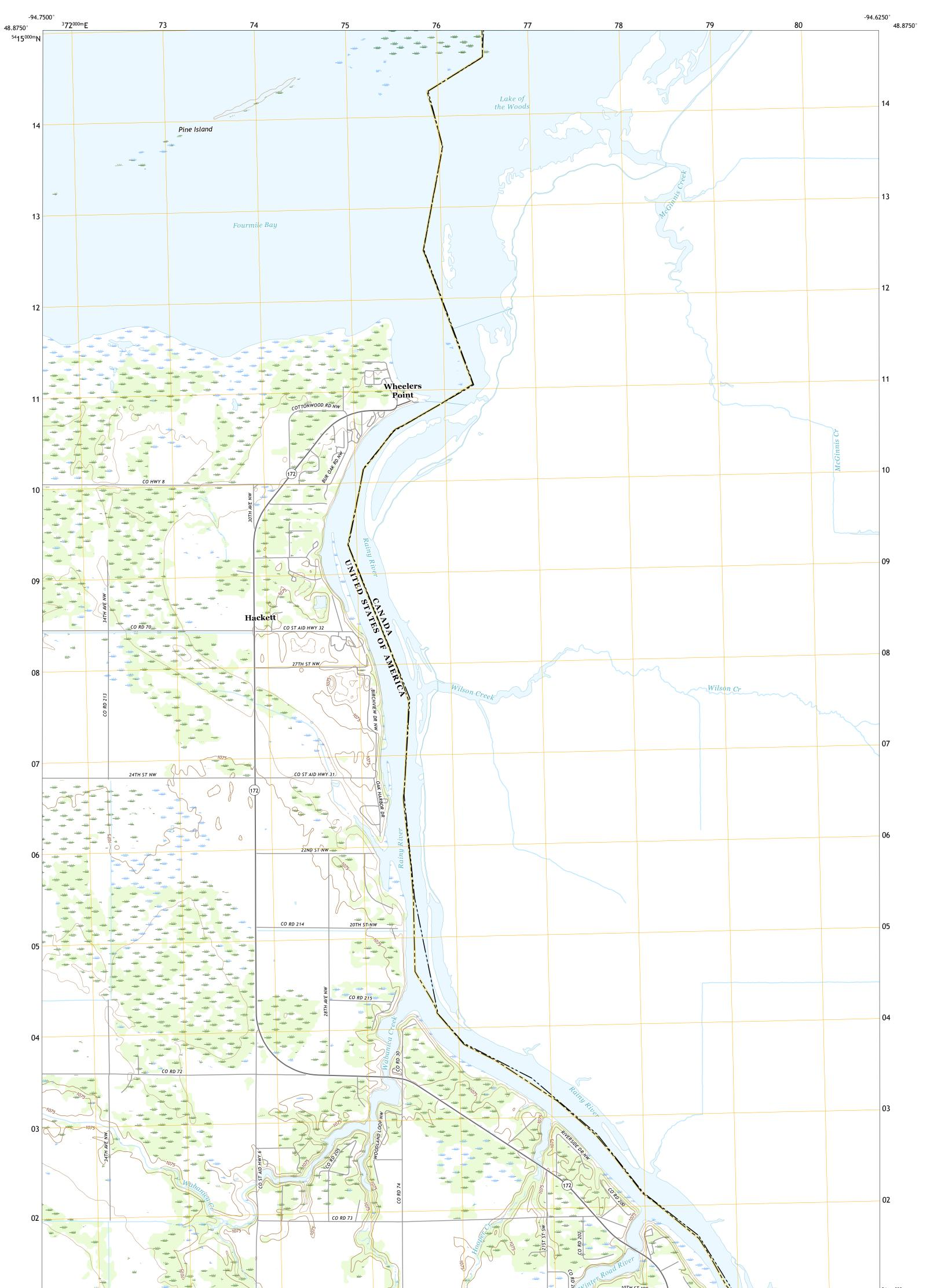
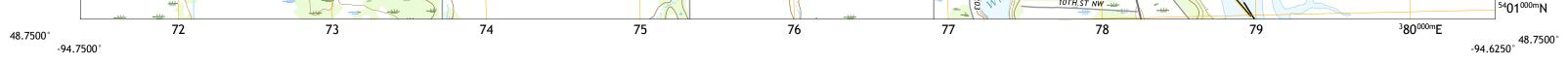




WHEELERS POINT QUADRANGLE MINNESOTA - LAKE OF THE WOODS COUNTY 7.5-MINUTE SERIES





Produced by the United States Geological Survey North American Datum of 1983 (NAD83) World Geodetic System of 1984 (WGS84). Projection and 1 000-meter grid:Universal Transverse Mercator, Zone 15U This map is not a legal document. Boundaries may be generalized for this map scale. Private lands within government reservations may not be shown. Obtain permission before entering private lands.

 Imagery......NAIP, August 2017 - November 2017

 Roads......NAIP, August 2017 - November 2017

 Roads......Naioal
 U.S. Census Bureau, 2016

 Names.....GNIS, 1980

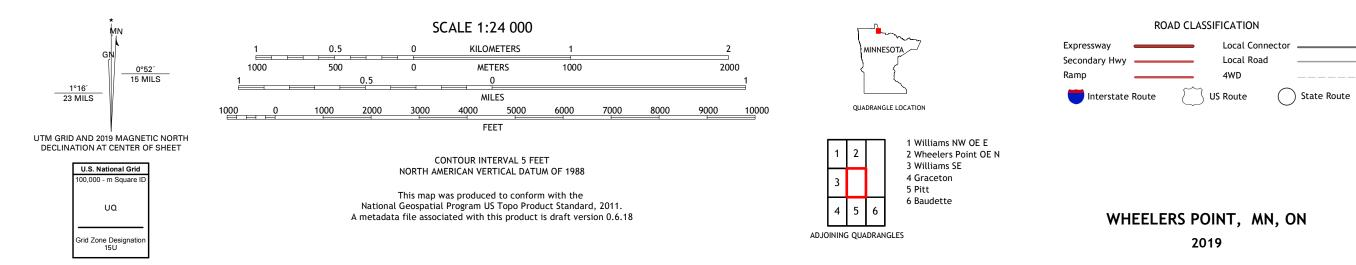
 Hydrography......Say
 National Hydrography Dataset, 1899 - 2018

 Contours.....National Elevation Dataset, 2012

 Boundaries.....Multiple sources; see metadata file 2015

 Public Land Survey System........BLM, 2017

 Wetlands......FWS National Wetlands Inventory 1981



NSN. 7643016373540 NGA REF NO. USGSX24K48564