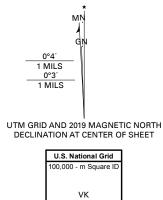


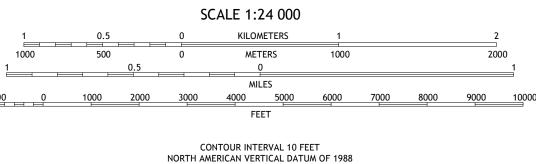


Produced by the United States Geological Survey

North American Datum of 1983 (NAD83)



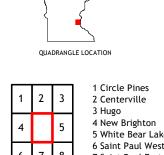
Grid Zone Designati 15T



This map was produced to conform with the

National Geospatial Program US Topo Product Standard, 2011.

A metadata file associated with this product is draft version 0.6.18



4WD

US Route

Secondary Hwy

Interstate Route

Ramp