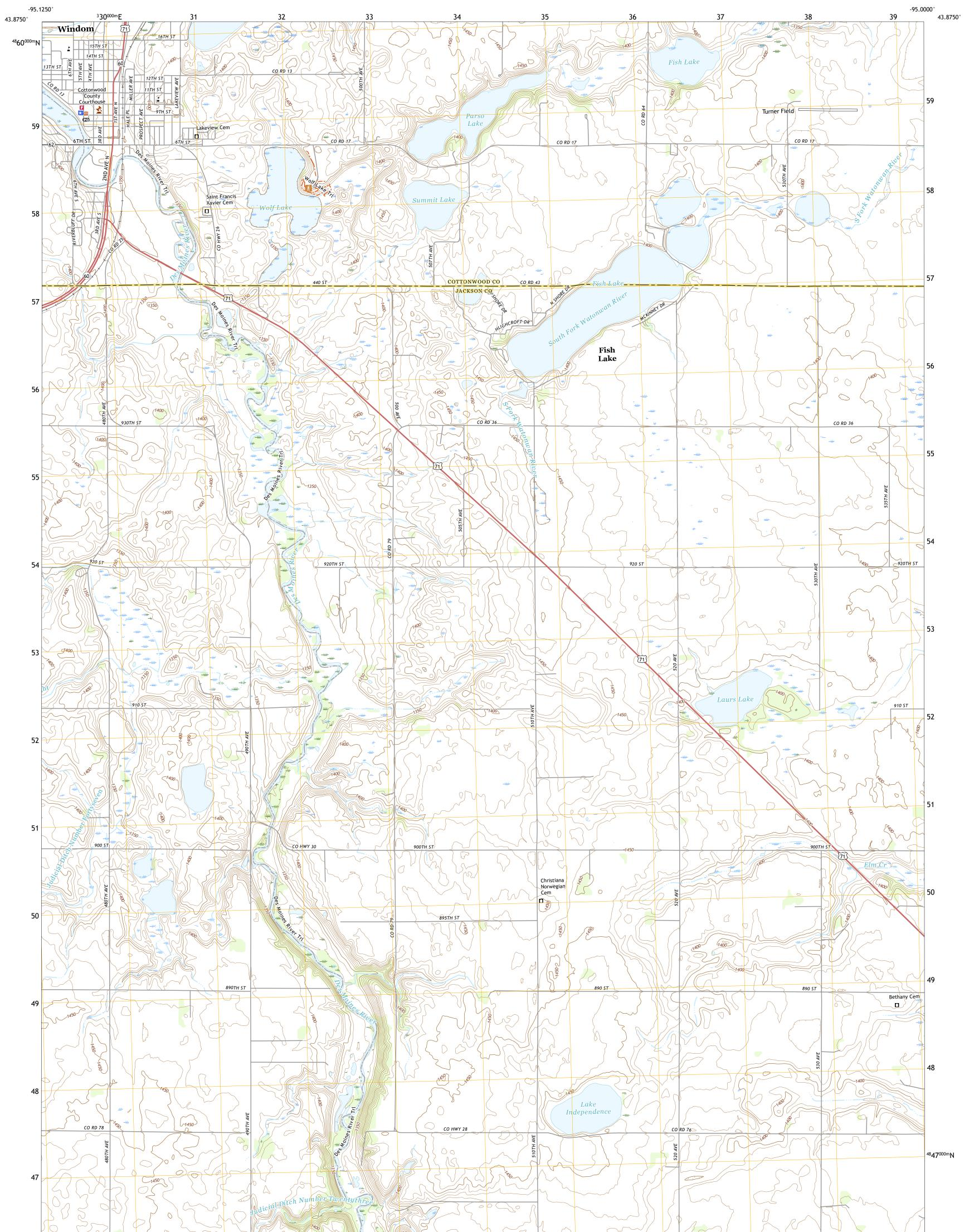
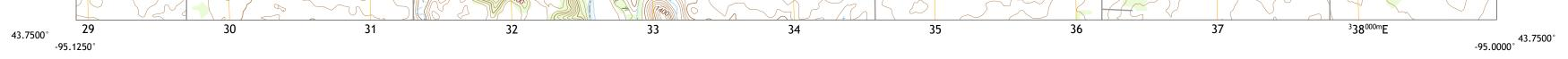


## U.S. DEPARTMENT OF THE INTERIOR U.S. GEOLOGICAL SURVEY



WINDOM QUADRANGLE MINNESOTA 7.5-MINUTE SERIES





Produced by the United States Geological Survey North American Datum of 1983 (NAD83) World Geodetic System of 1984 (WGS84). Projection and 1 000-meter grid:Universal Transverse Mercator, Zone 15T This map is not a legal document. Boundaries may be generalized for this map scale. Private lands within government reservations may not be shown. Obtain permission before entering private lands.

Imagery..... Roads...... Names..... ..........NAIP, July 2017 - November 2017 U.S. Census Bureau, 2016 ......GNIS, 2008 - 2021 .... 

 Names......GNN, 2008 - 2021

 Hydrography.....National Hydrography Dataset, 2002 - 2018

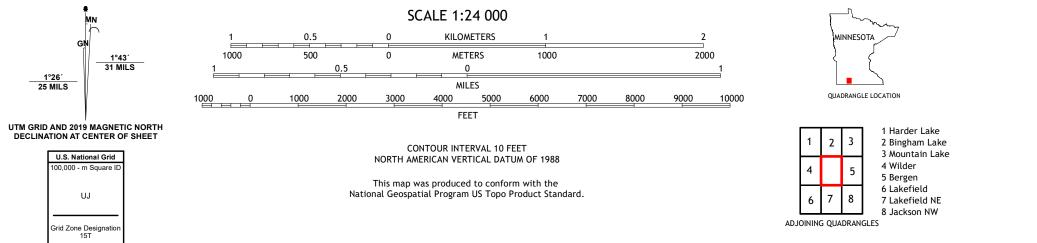
 Contours.....National Elevation Dataset, 2016

 Boundaries.....Multiple sources; see metadata file 2016 - 2021

 Public Land Survey System......BLM, 2020

 Wetlands......FWS National Wetlands Inventory 2011

 1°26´ 25 MILS





WINDOM, MN

2022

