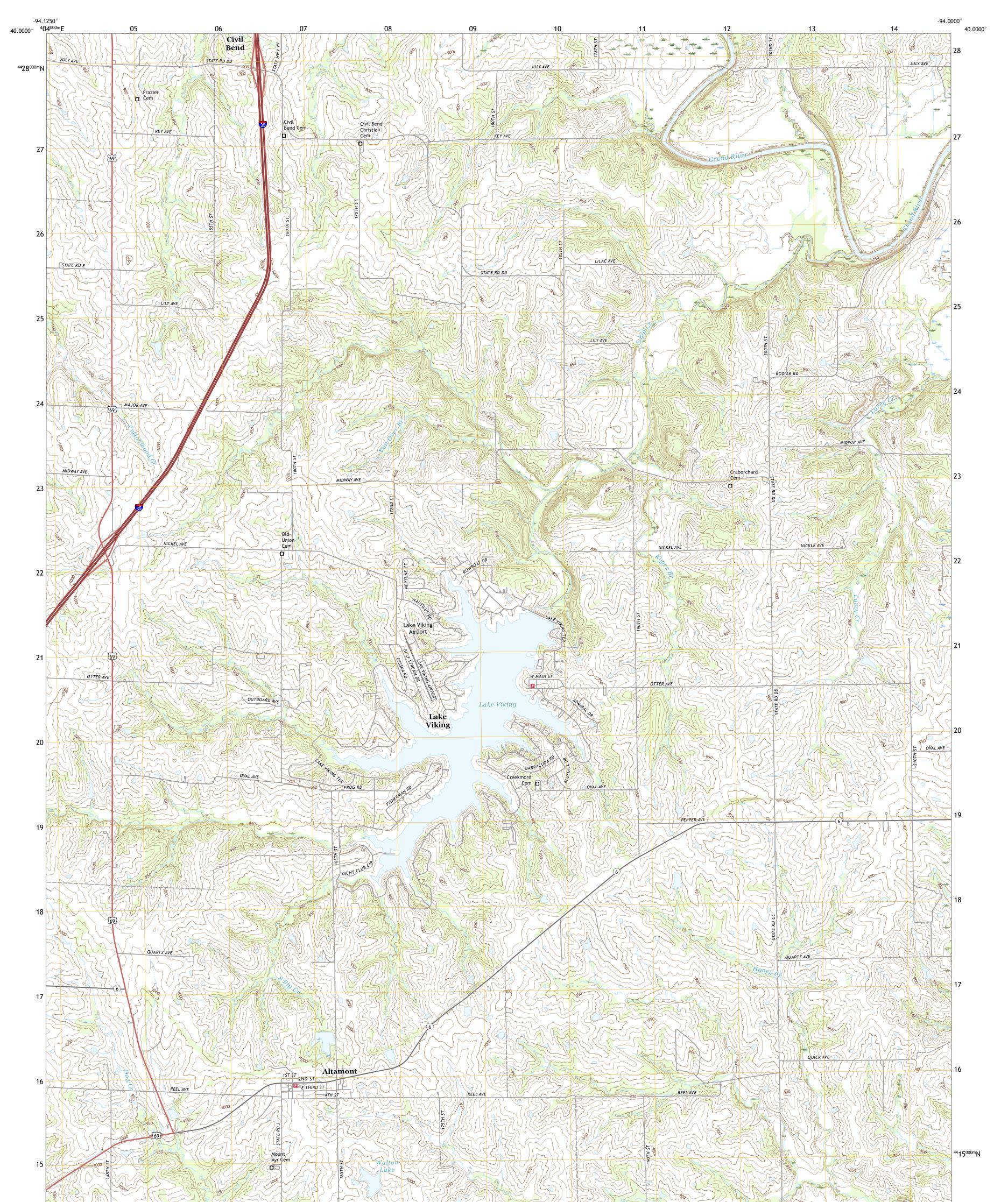



## U.S. DEPARTMENT OF THE INTERIOR U.S. GEOLOGICAL SURVEY



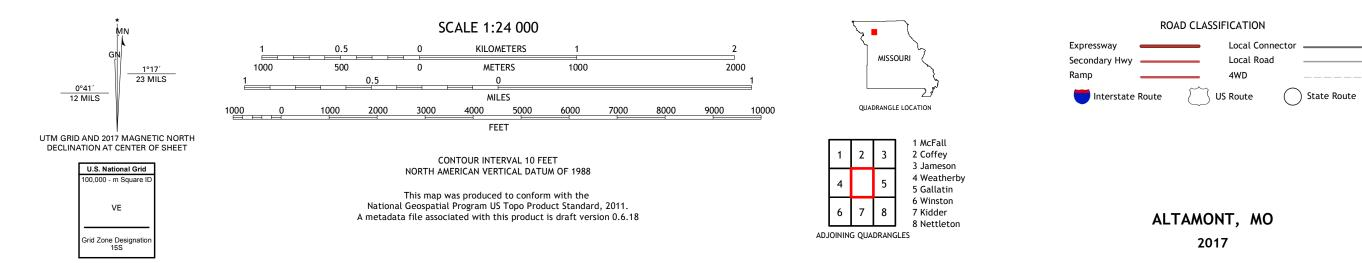
ALTAMONT QUADRANGLE MISSOURI - DAVIESS COUNTY 7.5-MINUTE SERIES





Produced by the United States Geological Survey North American Datum of 1983 (NAD83) World Geodetic System of 1984 (WGS84). Projection and 1 000-meter grid:Universal Transverse Mercator, Zone 155 This map is not a legal document. Boundaries may be generalized for this map scale. Private lands within government reservations may not be shown. Obtain permission before entering private lands.

Imagery..... Roads..... Names..... ......NAIP, June 2016 - July 2016 U.S. Census Bureau, 2016 ......GNIS, 1980 - 2017 .... Names......GNN, 1980 - 2017 Hydrography.....GNN, 1980 - 2017 Contours.....National Hydrography Dataset, 2002 - 2016 Contours.....National Elevation Dataset, 2014 Boundaries......Multiple sources; see metadata file 2014 - 2016 Public Land Survey System.......BLM, 2017 Wetlands......FWS National Wetlands Inventory 1983



NSN. 7643016373620 NGA REF NO. US GS X 24 K 739

\_\_\_\_