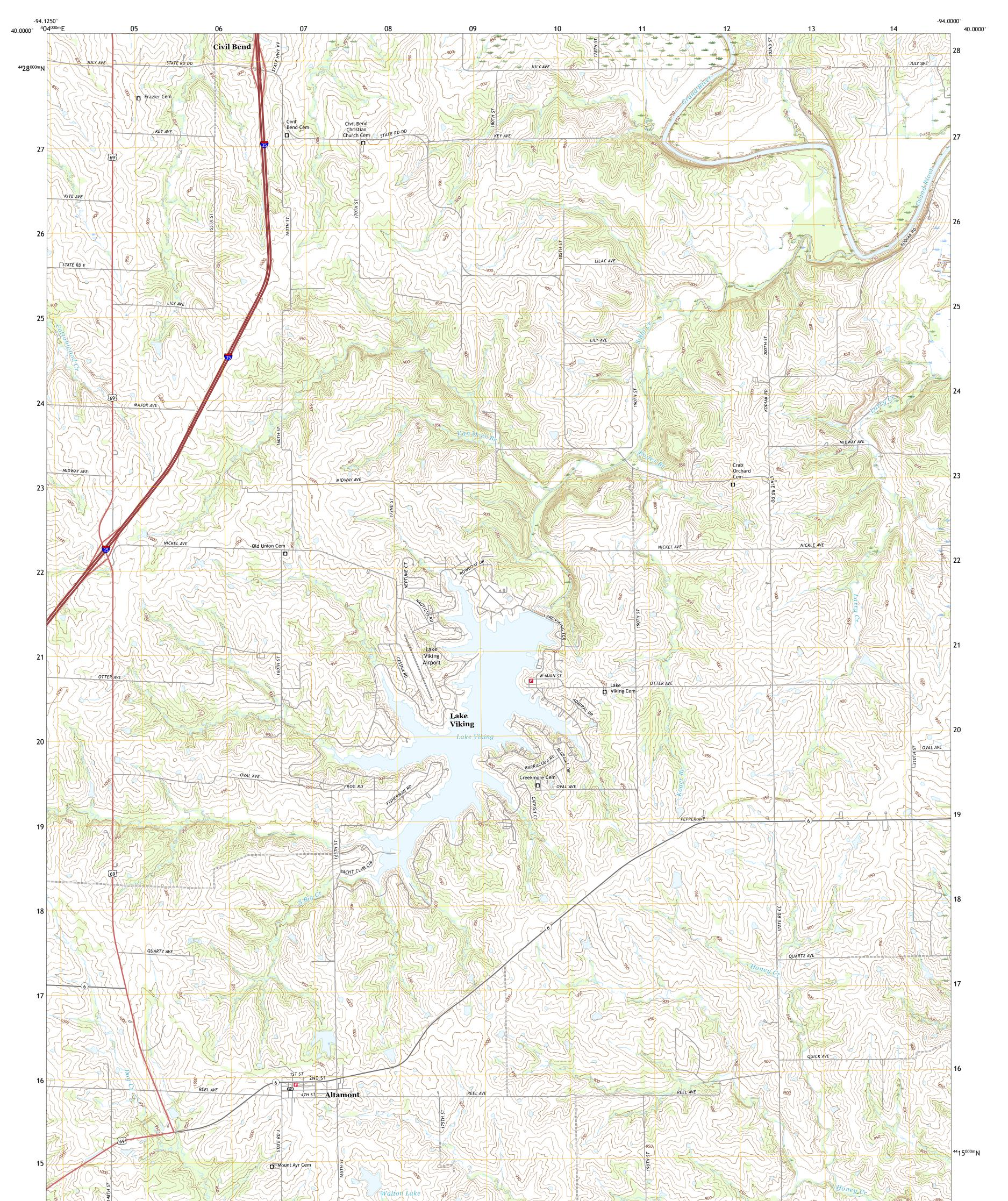
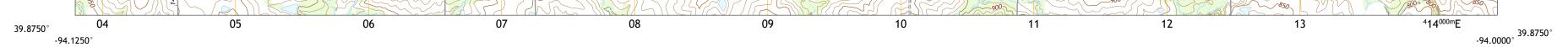


U.S. DEPARTMENT OF THE INTERIOR U.S. GEOLOGICAL SURVEY



ALTAMONT QUADRANGLE MISSOURI - DAVIESS COUNTY 7.5-MINUTE SERIES





Produced by the United States Geological Survey North American Datum of 1983 (NAD83) World Geodetic System of 1984 (WGS84). Projection and 1 000-meter grid:Universal Transverse Mercator, Zone 155 This map is not a legal document. Boundaries may be generalized for this map scale. Private lands within government reservations may not be shown. Obtain permission before entering private lands.

 Imagery......NAIP, June 2020 - June 2020

 Roads......NAIP, June 2020 - June 2020

 Roads......Naional Bureau, 2016

 Names......GNIS, 1980 - 2020

 Hydrography......GNIS, 1980 - 2020

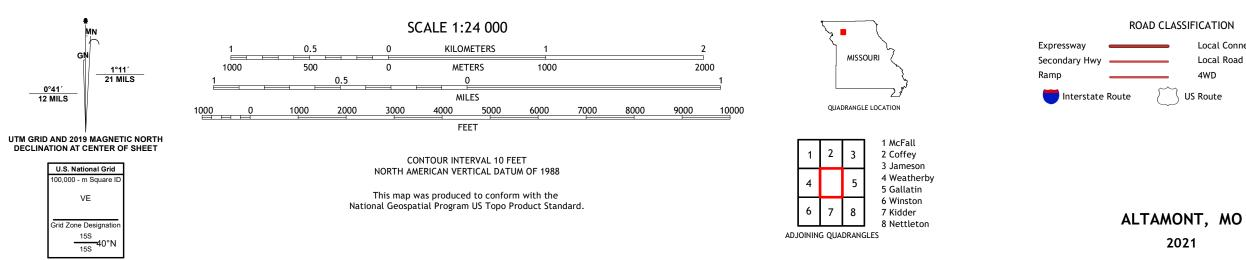
 Hydrography......National Hydrography Dataset, 2002 - 2018

 Contours......National Elevation Dataset, 2014

 Boundaries......Multiple sources; see metadata file 2018 - 2020

 Public Land Survey System.......BLM, 2020

 Wetlands......FWS National Wetlands Inventory Not Available





Local Connector

State Route

Local Road

4WD

2021