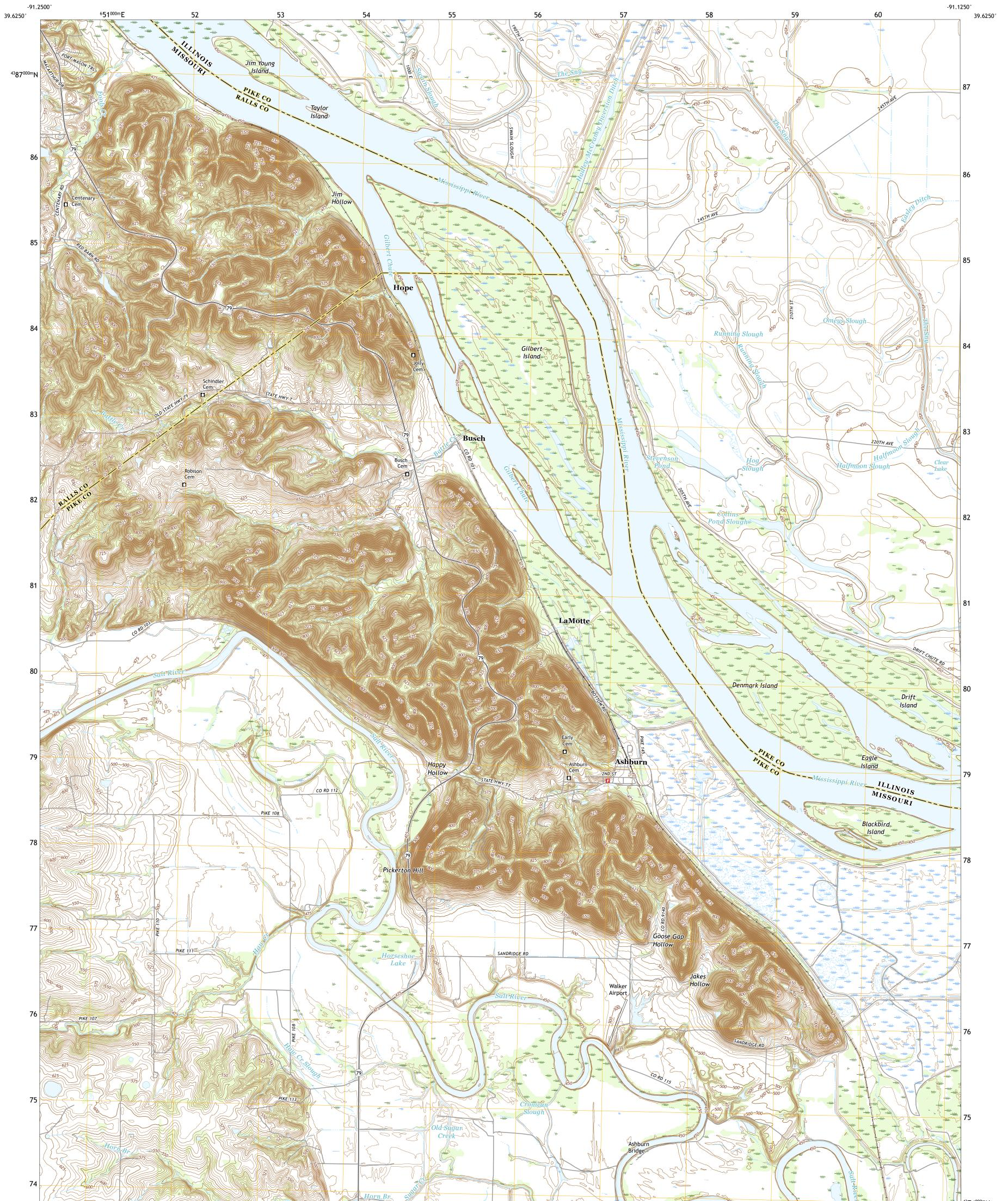
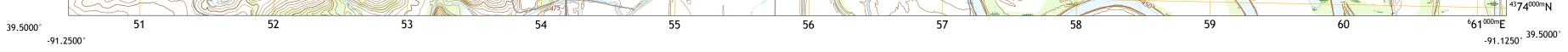


U.S. DEPARTMENT OF THE INTERIOR U.S. GEOLOGICAL SURVEY



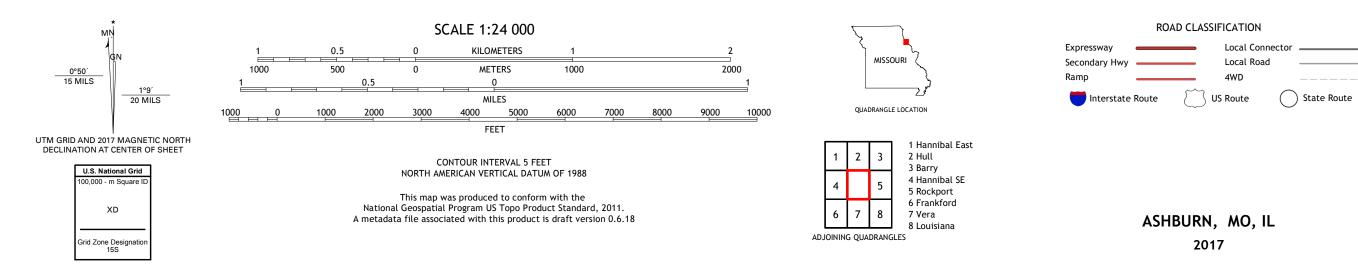
ASHBURN QUADRANGLE MISSOURI - ILLINOIS 7.5-MINUTE SERIES





Produced by the United States Geological Survey North American Datum of 1983 (NAD83) World Geodetic System of 1984 (WGS84). Projection and 1 000-meter grid:Universal Transverse Mercator, Zone 155 This map is not a legal document. Boundaries may be generalized for this map scale. Private lands within government reservations may not be shown. Obtain permission before entering private lands.

Imagery......NAIP, August 2015 - October 2016 Roads......U.S. Census Bureau, 2016 Names......GNIS, 1980 - 2017 Hydrography......GNIS, 1980 - 2017 Contours.....National Hydrography Dataset, 2002 - 2017 Contours.....National Elevation Dataset, 2008 - 2016 Boundaries......Multiple sources; see metadata file 2014 - 2016 Public Land Survey System.......BLM, 2015 - 2017 Wetlands.....FWS National Wetlands Inventory 1984 - 1985



NSN. 7643016373644 NGA REF NO. US GS X 24 K 1628