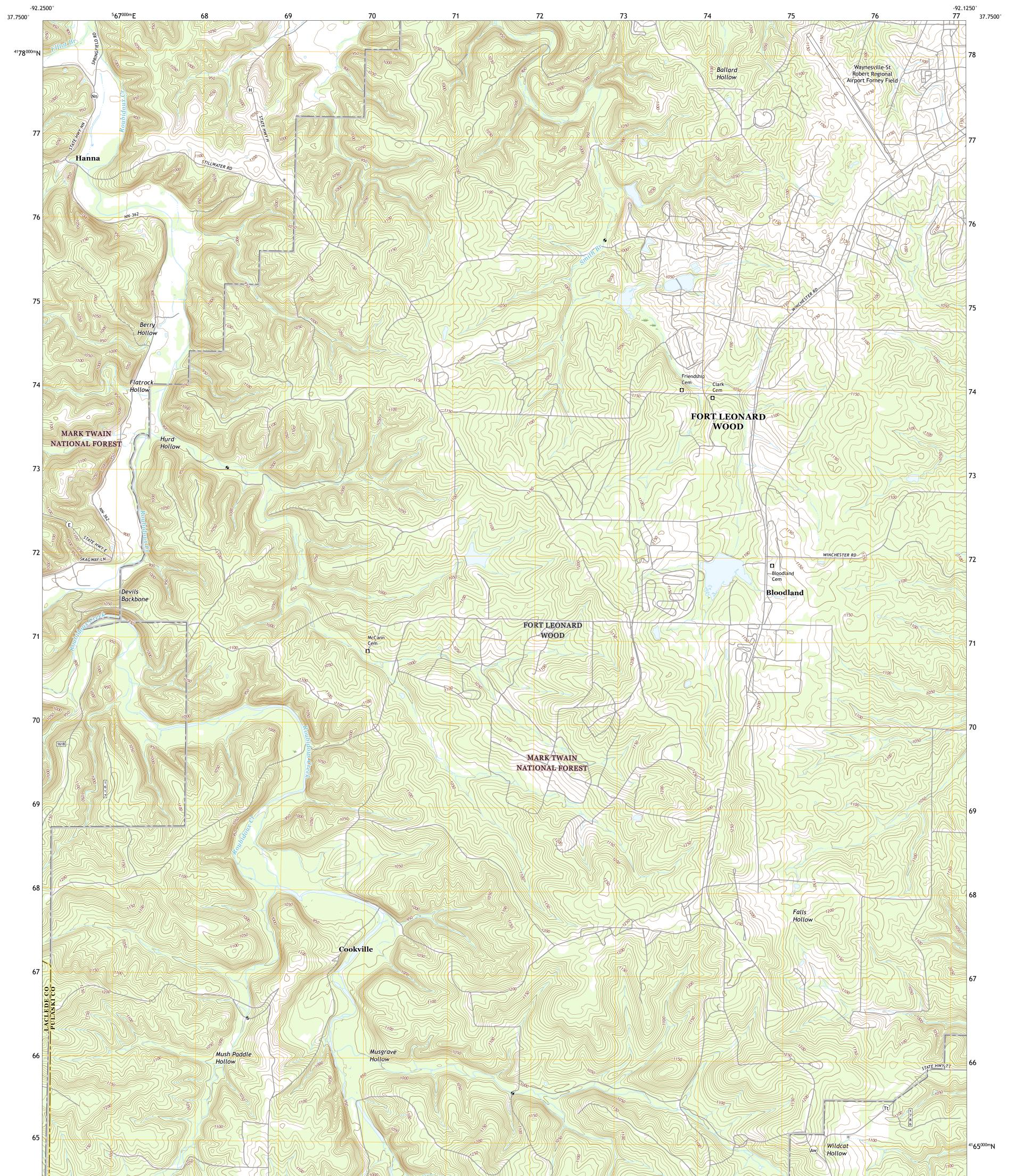




USSEST SEPARCE USSEST

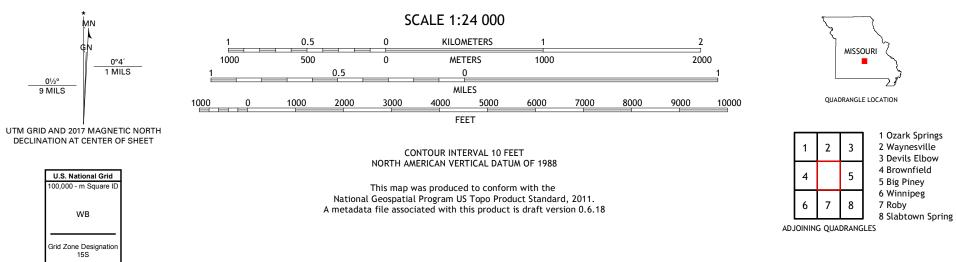
BLOODLAND QUADRANGLE MISSOURI 7.5-MINUTE SERIES

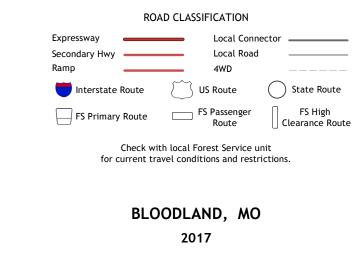




Produced by the United States Geological Survey North American Datum of 1983 (NAD83) World Geodetic System of 1984 (WGS84). Projection and 1 000-meter grid:Universal Transverse Mercator, Zone 155 This map is not a legal document. Boundaries may be generalized for this map scale. Private lands within government reservations may not be shown. Obtain permission before entering private lands.

....NAIP, July 2016 - October 2016 Imagery... Roads..... 01/2° 9 MILS





NSN. 7643016373709 NGA REF NO. US GS X 24 K 76432