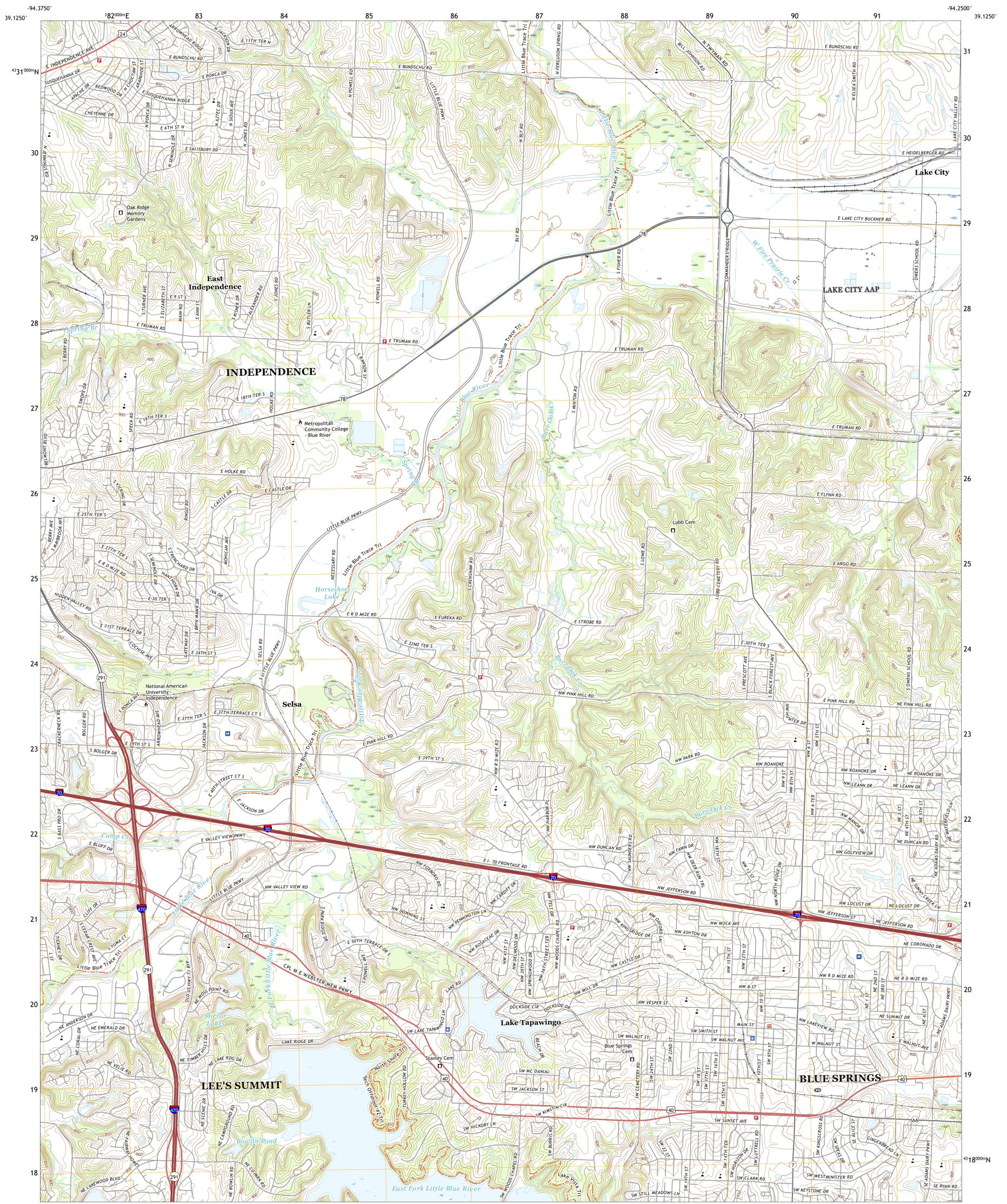


U.S. DEPARTMENT OF THE INTERIOR U.S. GEOLOGICAL SURVEY



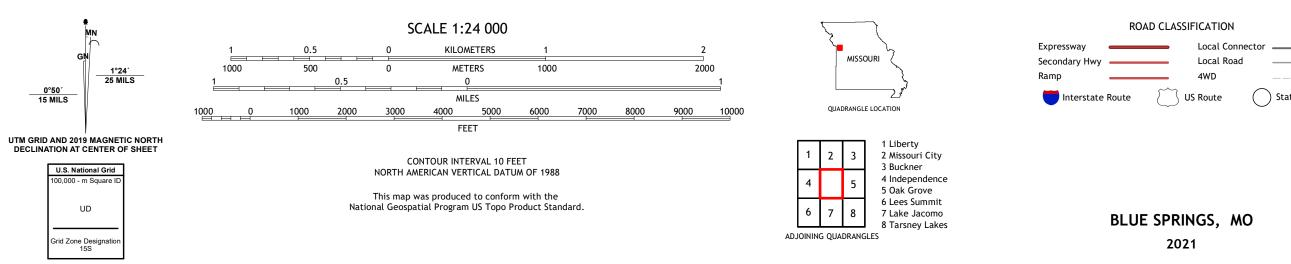
BLUE SPRINGS QUADRANGLE MISSOURI - JACKSON COUNTY 7.5-MINUTE SERIES






Produced by the United States Geological Survey North American Datum of 1983 (NAD83) World Geodetic System of 1984 (WGS84). Projection and 1 000-meter grid: Universal Transverse Mercator, Zone 15S This map is not a legal document. Boundaries may be generalized for this map scale. Private lands within government reservations may not be shown. Obtain permission before entering private lands.

lmagery..... Roads..... Names.....NAIP, June 2020 - June 2020U.S. Census Bureau, 2016GNIS, 1980 - 2020





State Route