


4WD

State Route

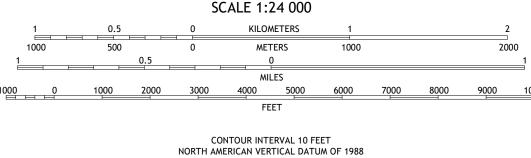
US Route

entering private lands.

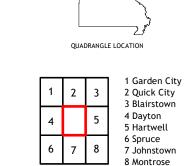


VC

Grid Zone Designatio 15S



This map was produced to conform with the National Geospatial Program US Topo Product Standard.



ADJOINING QUADRANGLES

Ramp

Interstate Route