


Produced by the United States Geological Survey

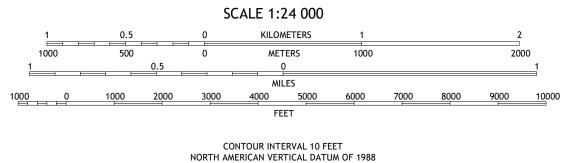
1 000-meter grid: Universal Transverse Mercator, Zone 15S\16S

North American Datum of 1983 (NAD83) World Geodetic System of 1984 (WGS84). Projection and

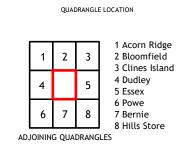


YA

BF



This map was produced to conform with the National Geospatial Program US Topo Product Standard.



MISSOURI