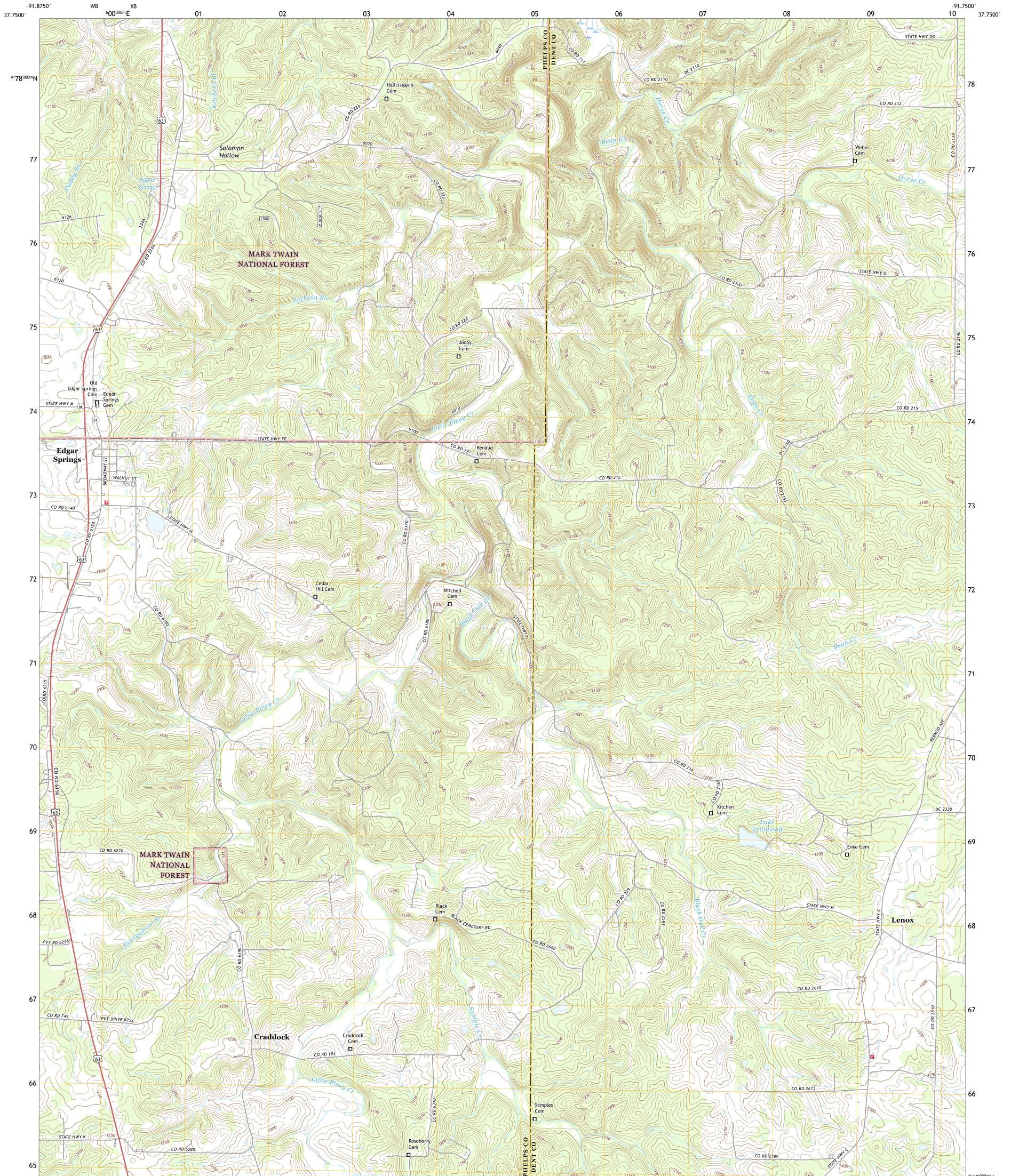




USEST SEPARCE USEST SEPARCE

EDGAR SPRINGS QUADRANGLE MISSOURI 7.5-MINUTE SERIES






Produced by the United States Geological Survey North American Datum of 1983 (NAD83) World Geodetic System of 1984 (WGS84). Projection and 1 000-meter grid:Universal Transverse Mercator, Zone 155 This map is not a legal document. Boundaries may be generalized for this map scale. Private lands within government reservations may not be shown. Obtain permission before entering private lands.

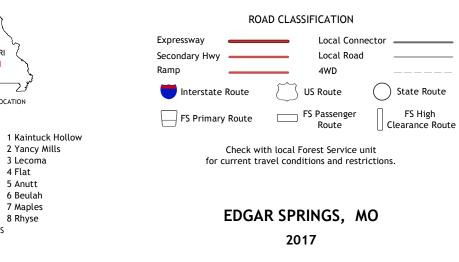
.....NAIP, June 2016 - October 2016 Imagery.... Roads.....  МŅ 1

0°13′ 4 MILS

WB

ĠN





2

