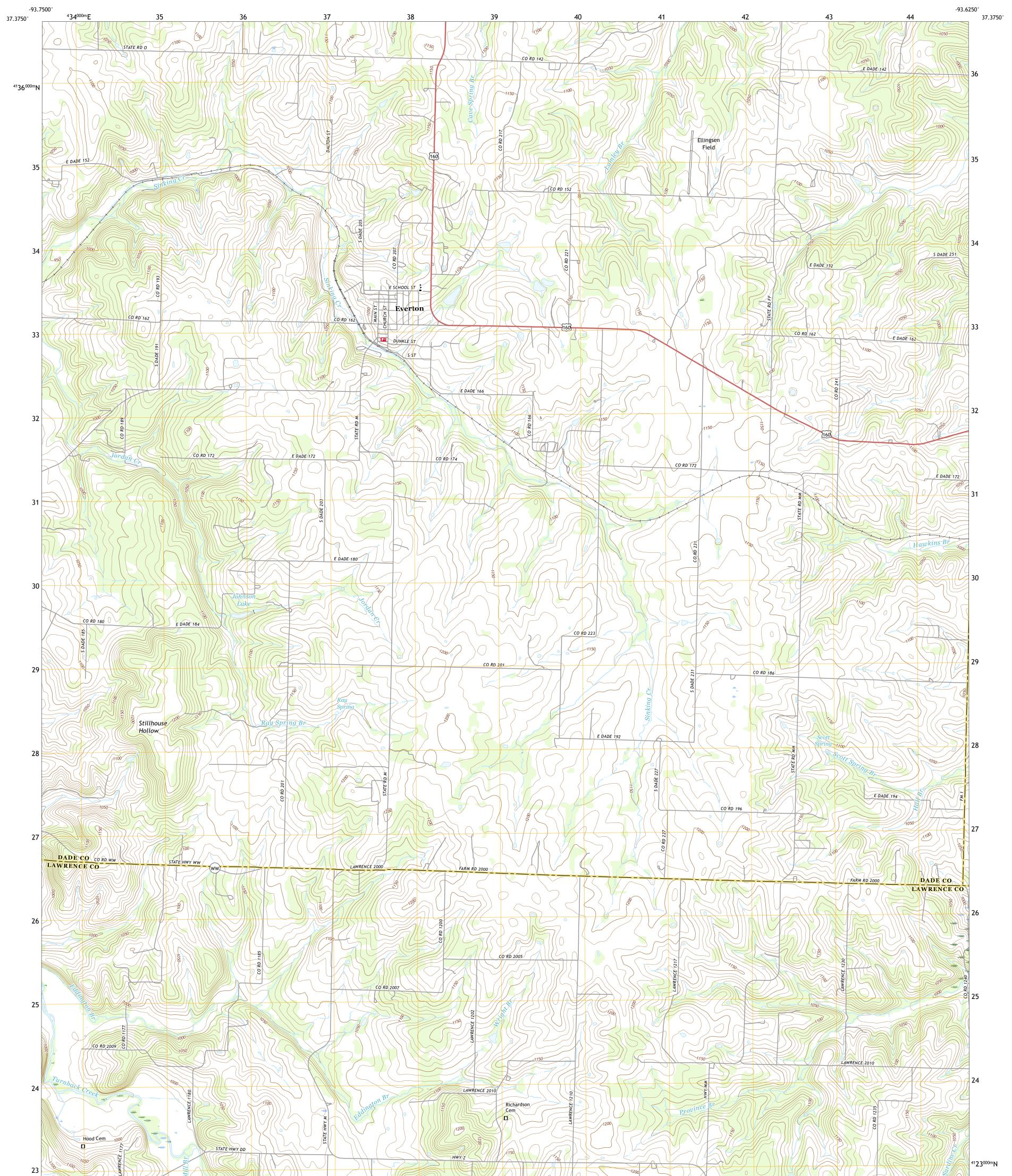



U.S. DEPARTMENT OF THE INTERIOR U.S. GEOLOGICAL SURVEY




EVERTON QUADRANGLE MISSOURI 7.5-MINUTE SERIES





Produced by the United States Geological Survey North American Datum of 1983 (NAD83) World Geodetic System of 1984 (WGS84). Projection and 1 000-meter grid:Universal Transverse Mercator, Zone 15S This map is not a legal document. Boundaries may be generalized for this map scale. Private lands within government reservations may not be shown. Obtain permission before entering private lands.

Imagery......NAIP, July 2016 - October2016Roads.....U.S.CensusBureau,2016Names......GNIS, 1980 - 2017Hydrography Dataset,2002 - 2016Hydrography.....NationalHydrography Dataset,2002 - 2016Contours.....NationalElevationDataset,2002Boundaries.....Multiplesources;seemetadatafile2014 -PublicLandSurveySystem......BLM,2017Wetlands......FWSNationalWetlandsInventory1985



NSN. 7643016373968 NGA REF NO. US GS X 24 K 14 7 19