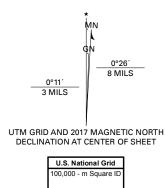




Produced by the United States Geological Survey

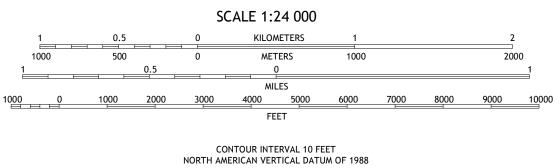
North American Datum of 1983 (NAD83) World Geodetic System of 1984 (WGS84). Projection and 1 000-meter grid:Universal Transverse Mercator, Zone 15S

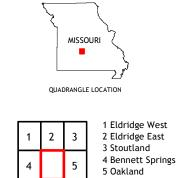
This map is not a legal document. Boundaries may be



WB

Grid Zone Designation 15S





ADJOINING QUADRANGLES

6 Phillipsburg 7 Brush Creek

8 Russ

