


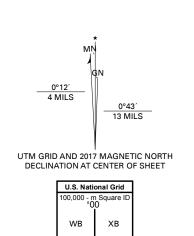
610<sup>000m</sup>E

-91.7500° <sup>37.5000°</sup>

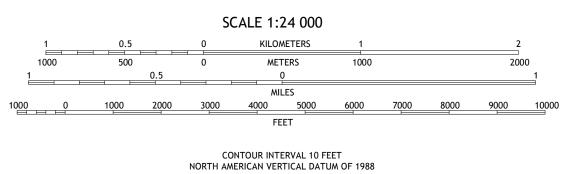


37.5000°

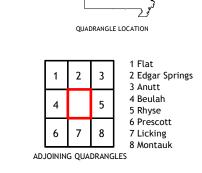
-91.8750°



Grid Zone Designation 15S



This map was produced to conform with the National Geospatial Program US Topo Product Standard, 2011. A metadata file associated with this product is draft version 0.6.18



MISSOURI