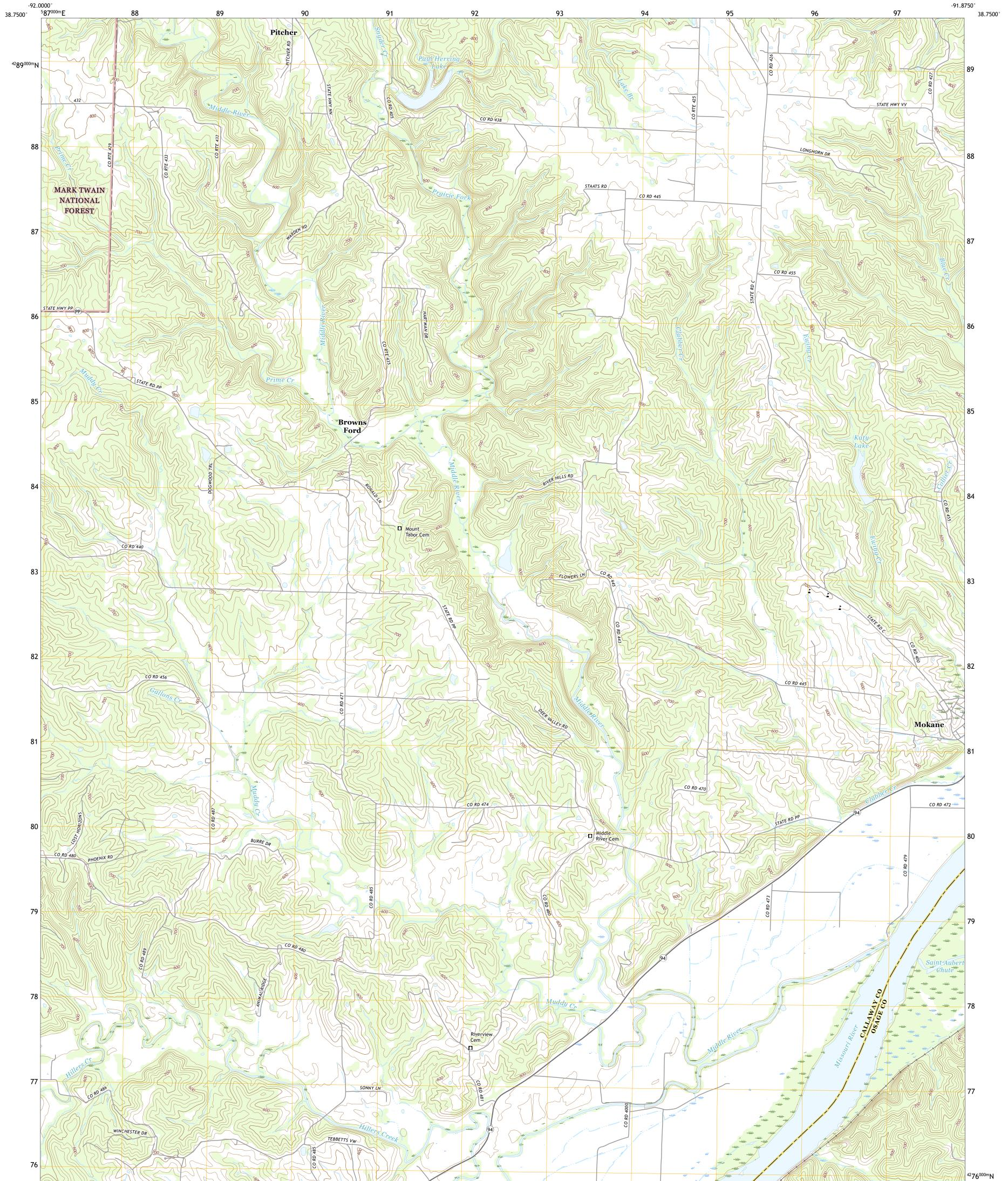


U.S. DEPARTMENT OF THE INTERIOR U.S. GEOLOGICAL SURVEY



USEST SEPARCE USEST SEPARCE

MOKANE WEST QUADRANGLE MISSOURI 7.5-MINUTE SERIES





Produced by the United States Geological Survey North American Datum of 1983 (NAD83) World Geodetic System of 1984 (WGS84). Projection and 1 000-meter grid:Universal Transverse Mercator, Zone 15S This map is not a legal document. Boundaries may be generalized for this map scale. Private lands within government reservations may not be shown. Obtain permission before entering private lands.

.....NAIP, June 2016 - October 2016 Imagery.... Roads.....

 Imagery
 NAIP, June 2016 - October 2016

 Roads
 U.S. Census Bureau, 2016

 Roads within US Forest Service Lands
 FSTopo Data

 with limited Forest Service updates, 2017

 Names
 GNIS, 1980 - 2017

 Hydrography
 Dataset, 2002 - 2016

 Contours
 National Hydrography Dataset, 2005 - 2011

 Boundaries
 Multiple sources; see metadata file 2017


 Public Land Survey System
 BLM, 2017

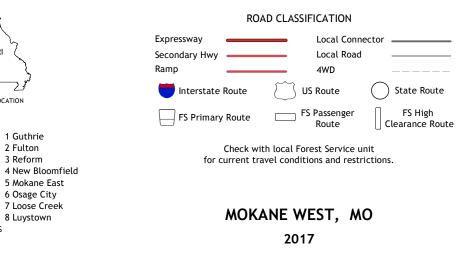
 Wetlands
 Inventory 1983 - 1986

 МŅ 1

0°12′ 4 MILS

GN





23