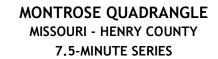
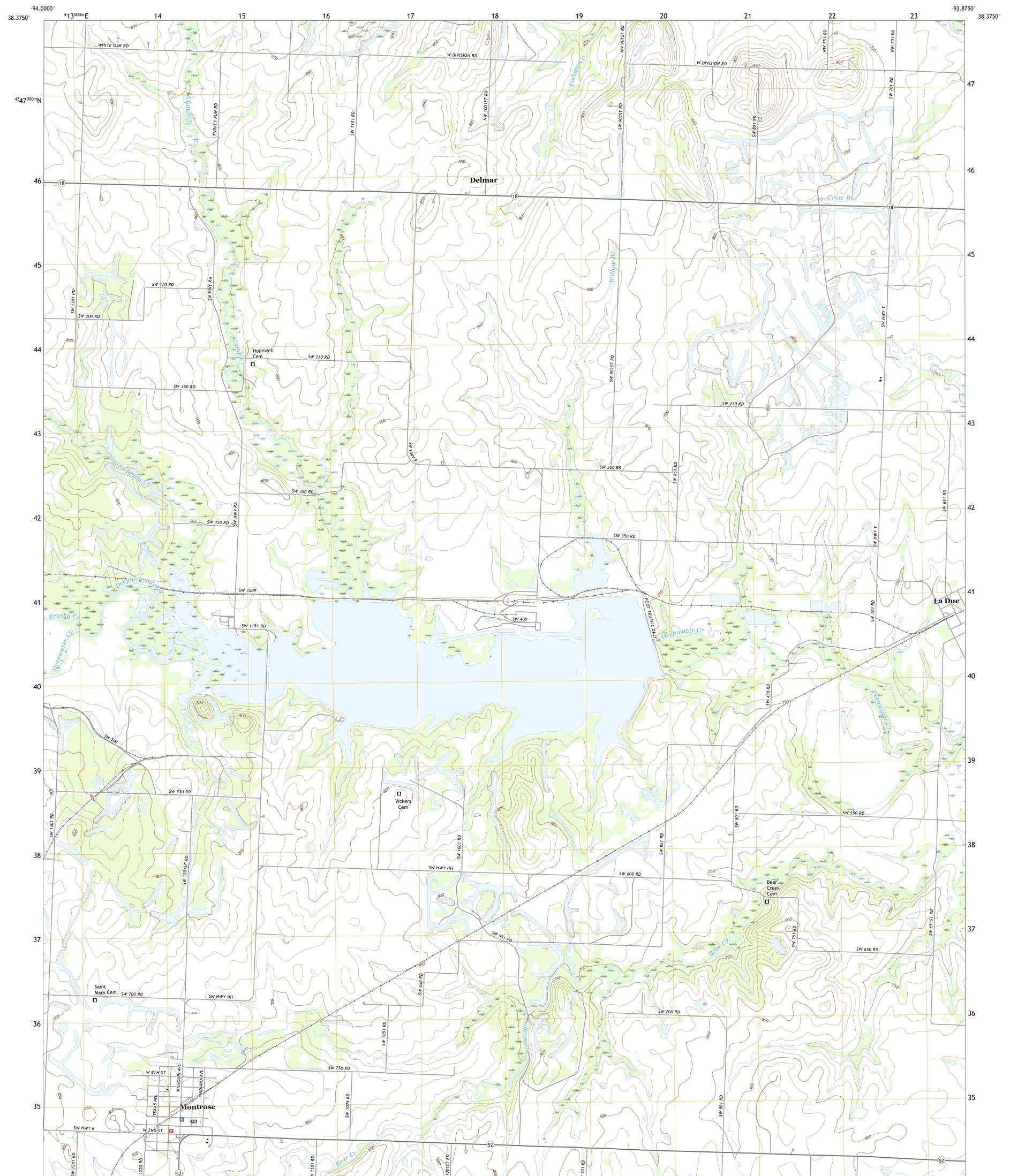
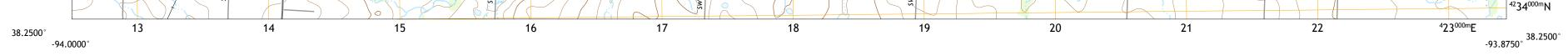


U.S. DEPARTMENT OF THE INTERIOR U.S. GEOLOGICAL SURVEY



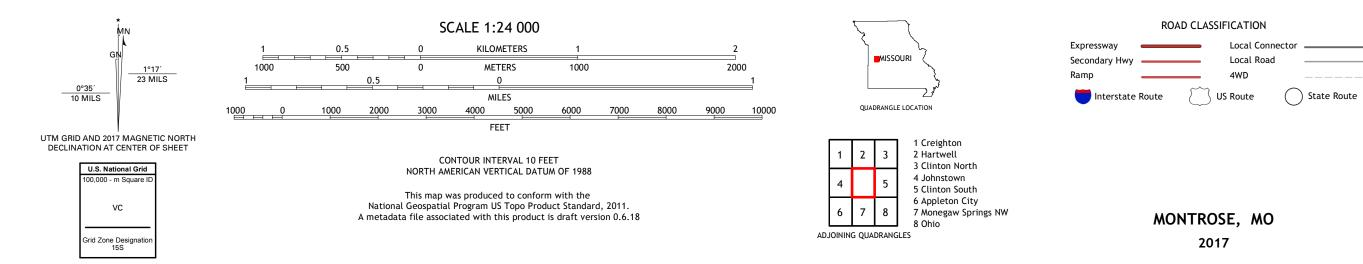






Produced by the United States Geological Survey North American Datum of 1983 (NAD83) World Geodetic System of 1984 (WGS84). Projection and 1 000-meter grid:Universal Transverse Mercator, Zone 155 This map is not a legal document. Boundaries may be generalized for this map scale. Private lands within government reservations may not be shown. Obtain permission before entering private lands.

Imagery.... Roads..... Names.....NAIP, July 2016 - October 2016 U.S. Census Bureau, 2016GNIS, 1980 - 2017 Names......GNN, 1980 - 2017 Hydrography.....GNN, 1980 - 2017 Contours.....National Hydrography Dataset, 2001 - 2016 Contours.....National Elevation Dataset, 2005 Boundaries.....Multiple sources; see metadata file 2014 - 2016 Public Land Survey System......BLM, 2017 Wetlands......BLM, 2017



NSN. 7643016374K30018 NGA REF NO. USGSX24K30018