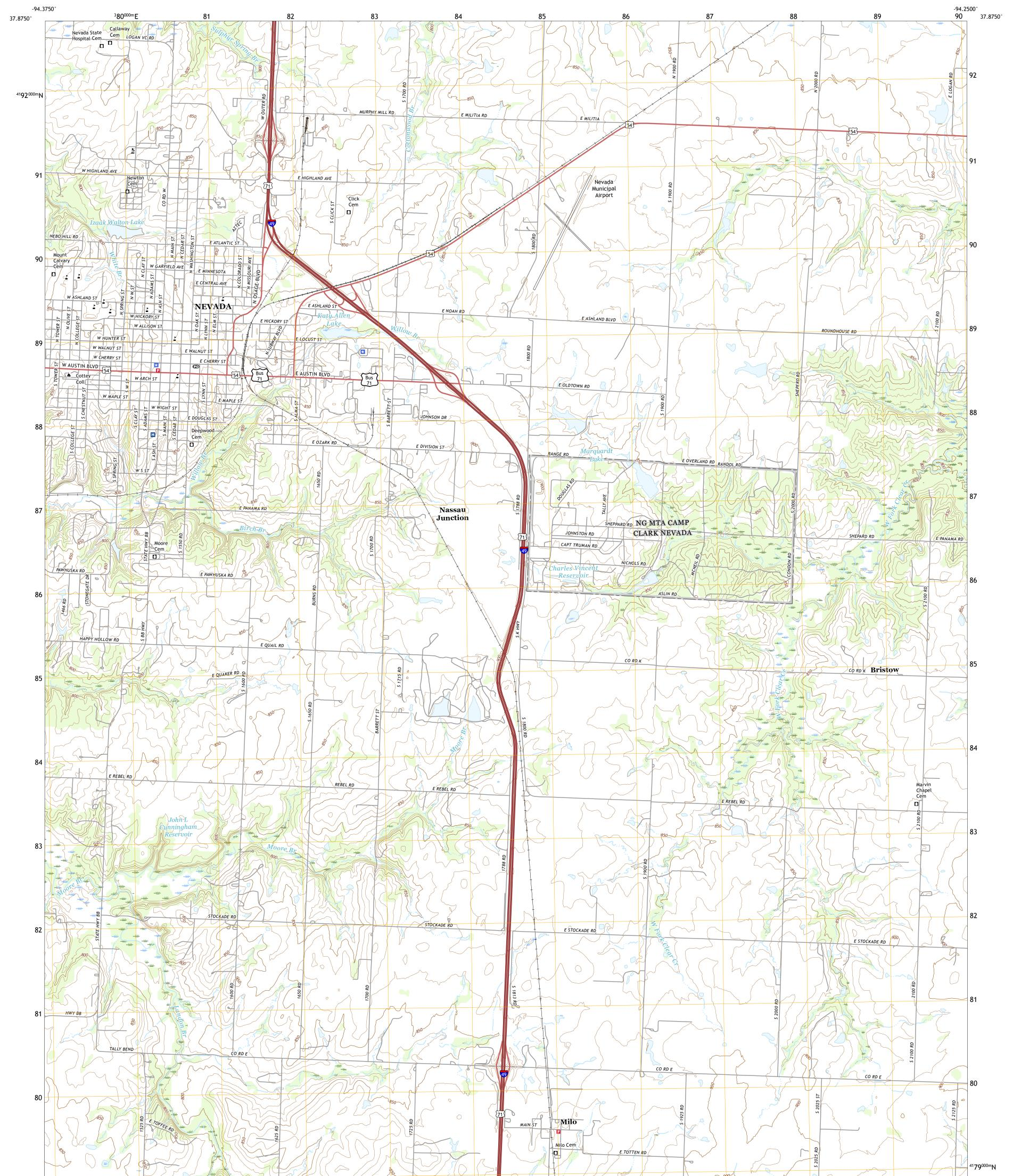
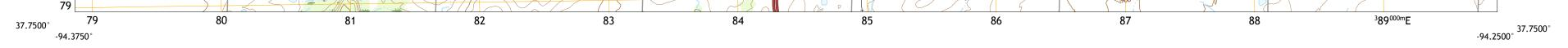


U.S. DEPARTMENT OF THE INTERIOR U.S. GEOLOGICAL SURVEY



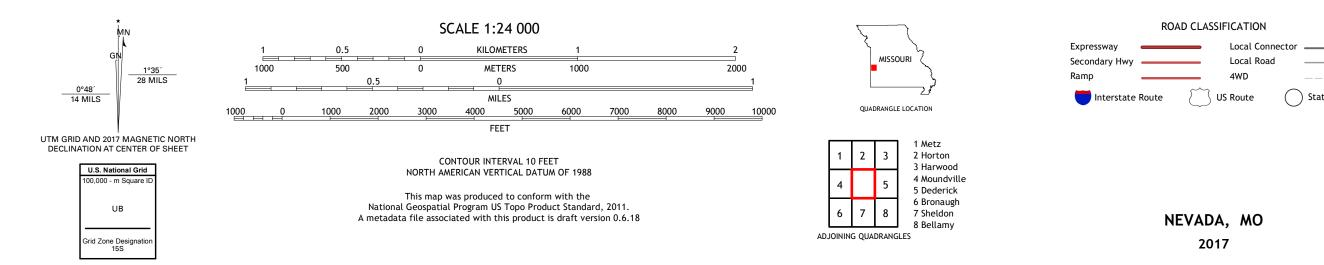
NEVADA QUADRANGLE MISSOURI - VERNON COUNTY 7.5-MINUTE SERIES





Produced by the United States Geological Survey North American Datum of 1983 (NAD83) World Geodetic System of 1984 (WGS84). Projection and 1 000-meter grid: Universal Transverse Mercator, Zone 15S This map is not a legal document. Boundaries may be generalized for this map scale. Private lands within government reservations may not be shown. Obtain permission before entering private lands.

......NAIP, July 2016 - October 2016 U.S. Census Bureau, 2016GNIS, 1980 - 2017 Imagery.... Roads..... GNIS, 1980 - 2017 Hydrography.....GNIS, 1980 - 2017 Contours.....National Hydrography Dataset, 2002 - 2014 Contours.....Multiple sources; see metadata file 2014 - 2016 Public Land Survey System.....BLM, 2017 Wetlands.....BLM, 2017





State Route