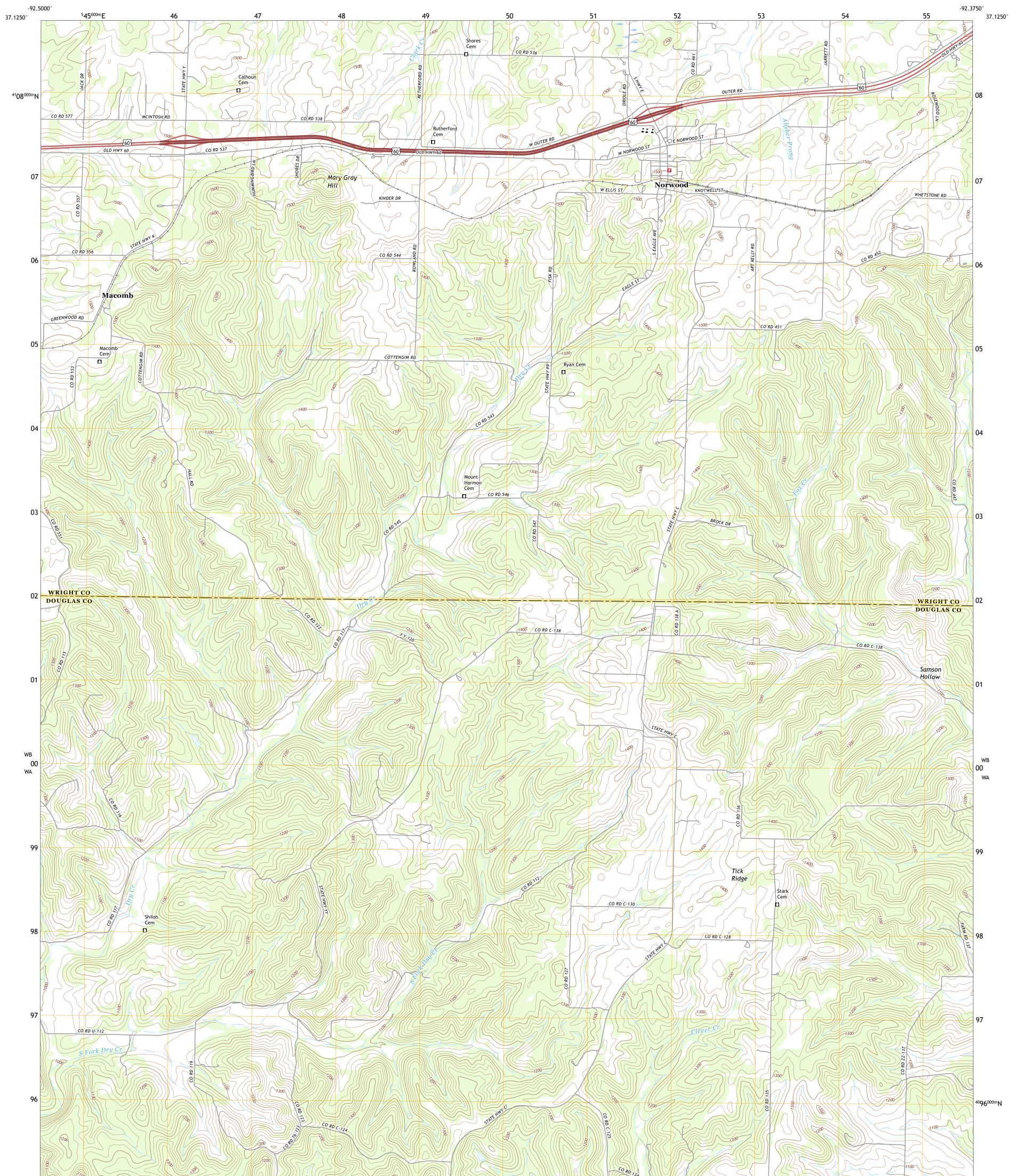
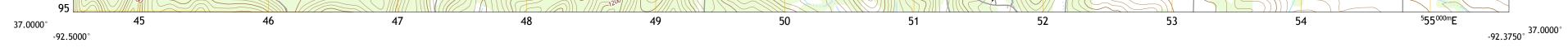


U.S. DEPARTMENT OF THE INTERIOR U.S. GEOLOGICAL SURVEY



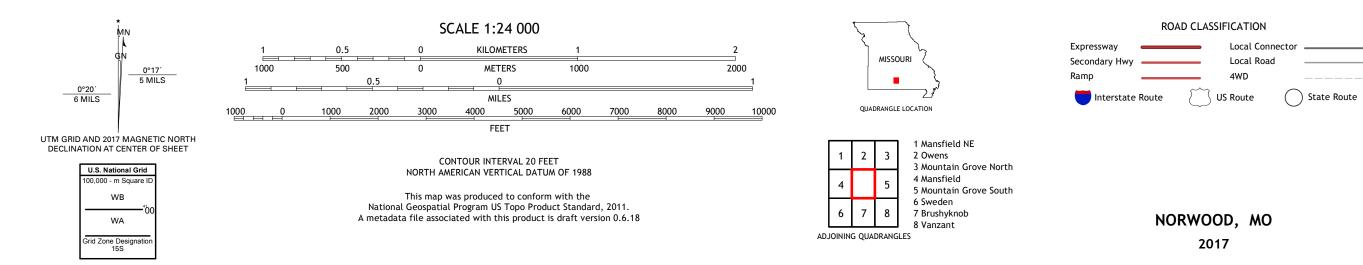
NORWOOD QUADRANGLE MISSOURI 7.5-MINUTE SERIES





Produced by the United States Geological Survey North American Datum of 1983 (NAD83) World Geodetic System of 1984 (WGS84). Projection and 1 000-meter grid:Universal Transverse Mercator, Zone 15S This map is not a legal document. Boundaries may be generalized for this map scale. Private lands within government reservations may not be shown. Obtain permission before entering private lands.

Imagery......NAIP, August 2016 - October 2016Roads.....U.S.CensusNames......GNIS, 1980 - 2017Hydrography.....NationalHydrography Dataset, 2002 - 2016Contours.....NationalElevationDataset, 2005Boundaries.....Multiplesources; seemetadatafile20162017Wetlands.....BLM, 2017Wetlands.....FWSNationalWetlandsInventory1983



NSN. 7 6 4 3 0 1 6 3 7 4 4 2 5 NGA REF NO. US GSX 2 4 K 3 2 6 0 7