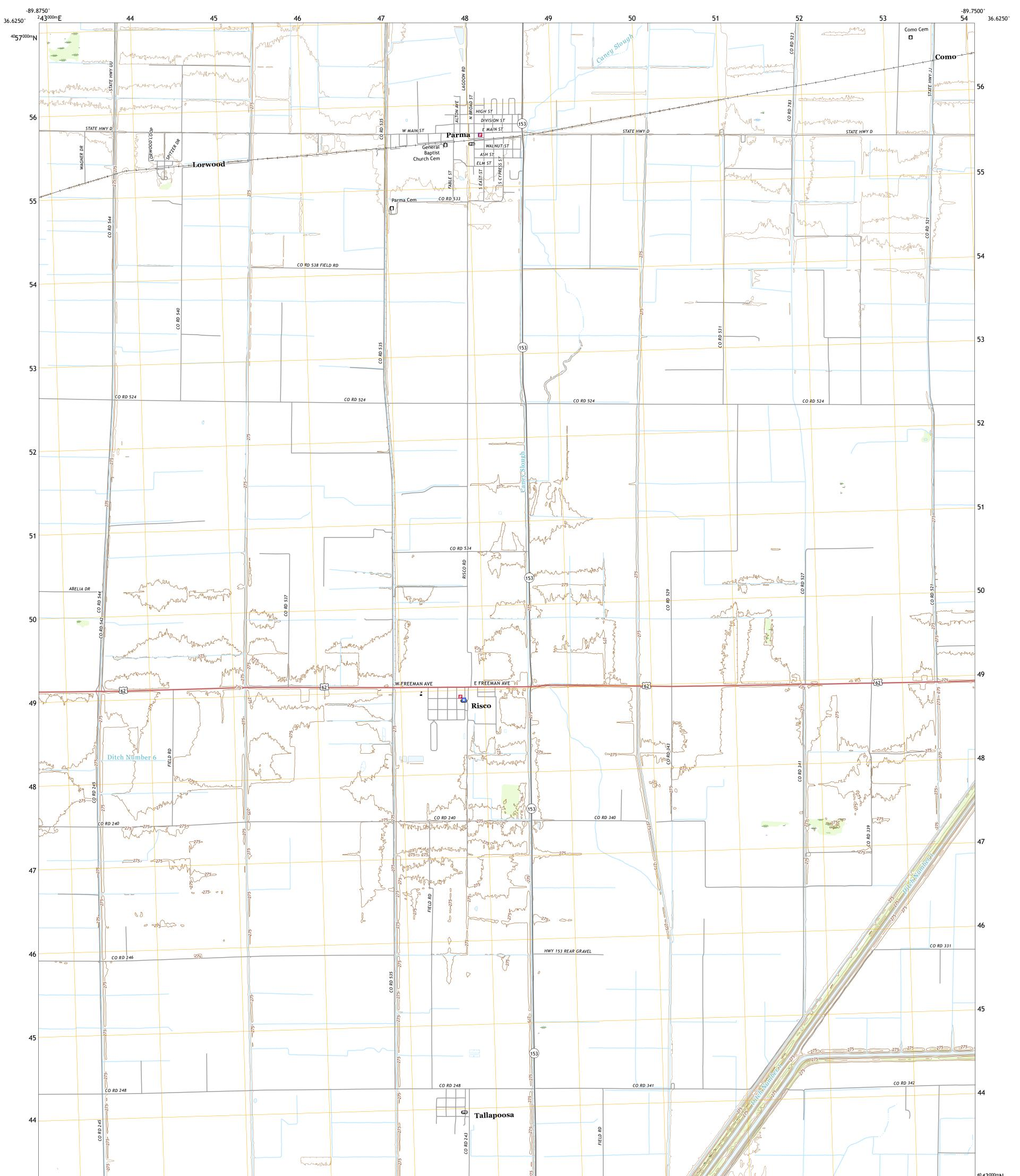



U.S. DEPARTMENT OF THE INTERIOR U.S. GEOLOGICAL SURVEY



PARMA QUADRANGLE MISSOURI - NEW MADRID COUNTY 7.5-MINUTE SERIES





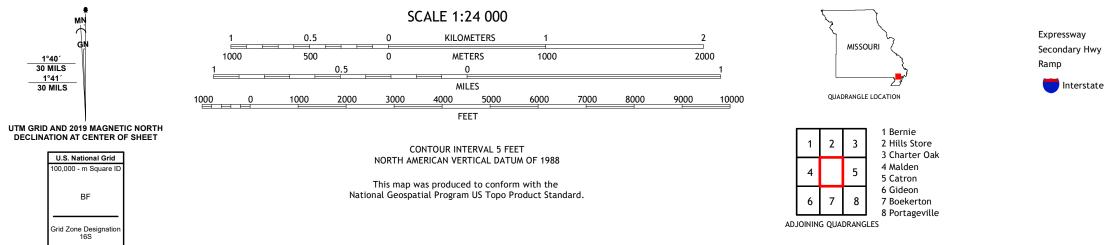
Produced by the United States Geological Survey North American Datum of 1983 (NAD83) World Geodetic System of 1984 (WGS84). Projection and 1 000-meter grid: Universal Transverse Mercator, Zone 16S This map is not a legal document. Boundaries may be generalized for this map scale. Private lands within government reservations may not be shown. Obtain permission before entering private lands.

lmagery..... Roads...... Names.....NAIP, August 2020 - August 2020 U.S. Census Bureau, 2016GNIS, 1980 - 2020 MŅ (

BF

1°40′ 30 MILS

1°41′ 30 MILS





PARMA, MO

2021

