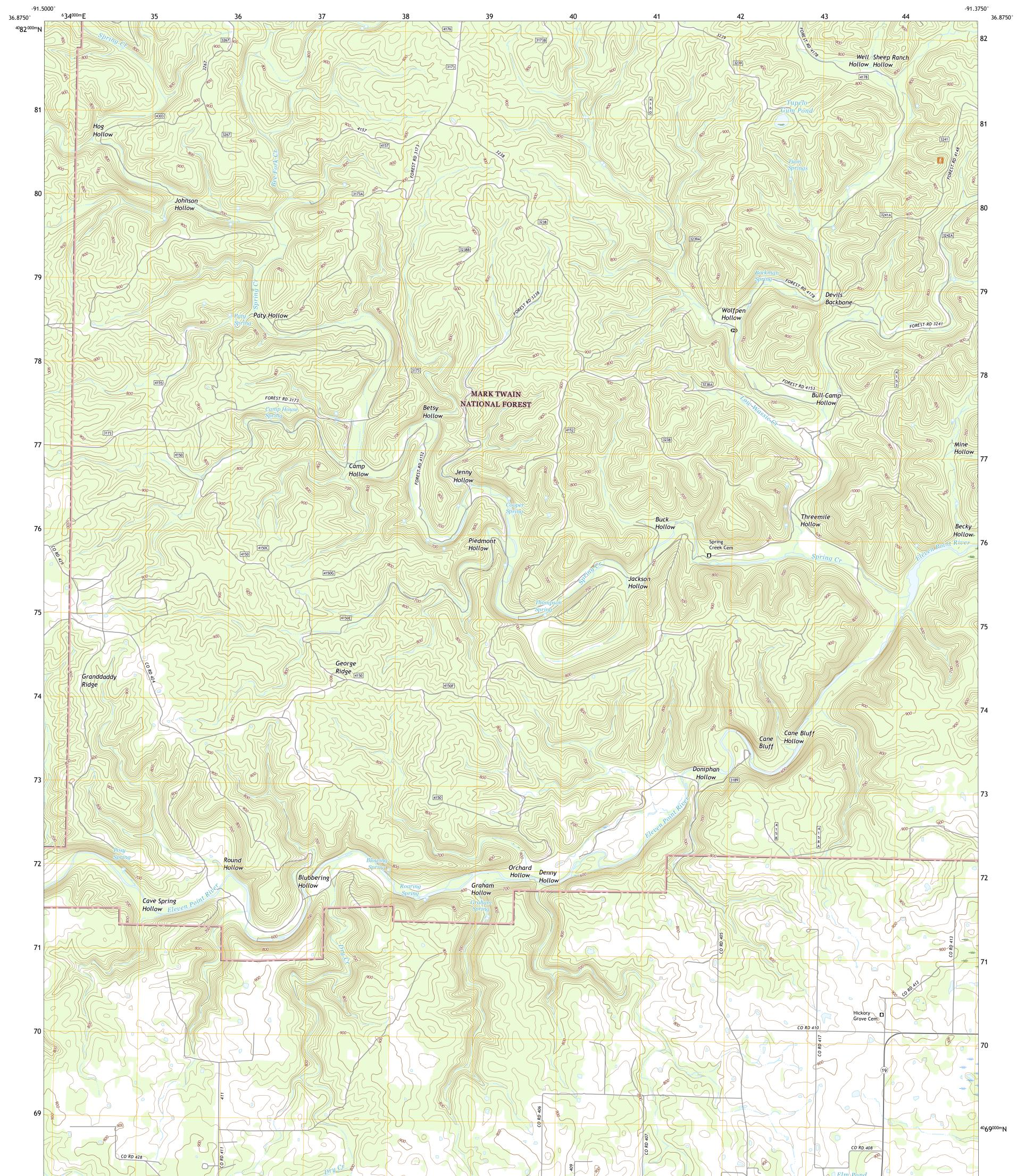


U.S. DEPARTMENT OF THE INTERIOR U.S. GEOLOGICAL SURVEY



USEST SEPARCE USEST SEPARCE

PIEDMONT HOLLOW QUADRANGLE MISSOURI - OREGON COUNTY 7.5-MINUTE SERIES





Produced by the United States Geological Survey North American Datum of 1983 (NAD83) World Geodetic System of 1984 (WGS84). Projection and 1 000-meter grid:Universal Transverse Mercator, Zone 155 This map is not a legal document. Boundaries may be generalized for this map scale. Private lands within government reservations may not be shown. Obtain permission before entering private lands.


.....NAIP, June 2016 - October 2016 ImageryNAIP, June 2016 - October 2016RoadsU.S. Census Bureau, 2016Roads within US Forest Service LandsFSTopo Datawith limited Forest Service updates, 2014 - 2017NamesGNIS, 1980 - 2016HydrographyNational Hydrography Dataset, 2001 - 2016ContoursNational Elevation Dataset, 2002 - 2006BoundariesMultiple sources; see metadata file 2017Public Land Survey SystemBLM, 2017WetlandsInventory 1984 Imagery.... Roads.....

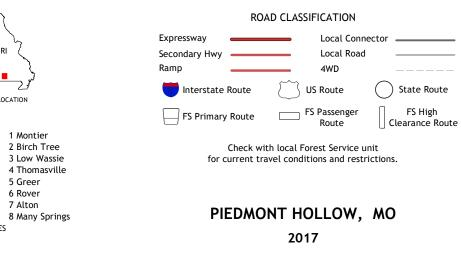
МŅ 1

0°25′ 7 MILS

ĠN

XA





NSN. 7 6 4 3 0 1 6 3 7 4 4 8 5 NGA REF NO. US GS X 2 4 K 3 5 0 5 9