


entering private lands.

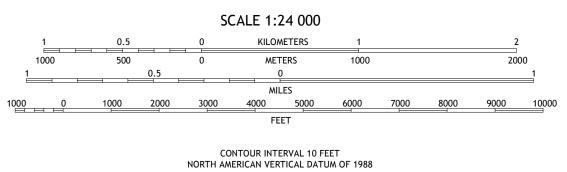
Public Land Survey System....

Imagery.... Roads..... Names.....

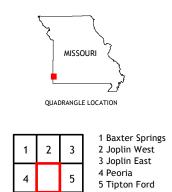


UA

Grid Zone Designation



This map was produced to conform with the National Geospatial Program US Topo Product Standard, 2011. A metadata file associated with this product is draft version 0.6.18



ADJOINING QUADRANGLES

6 Wyandotte 7 Seneca

8 Neosho West



