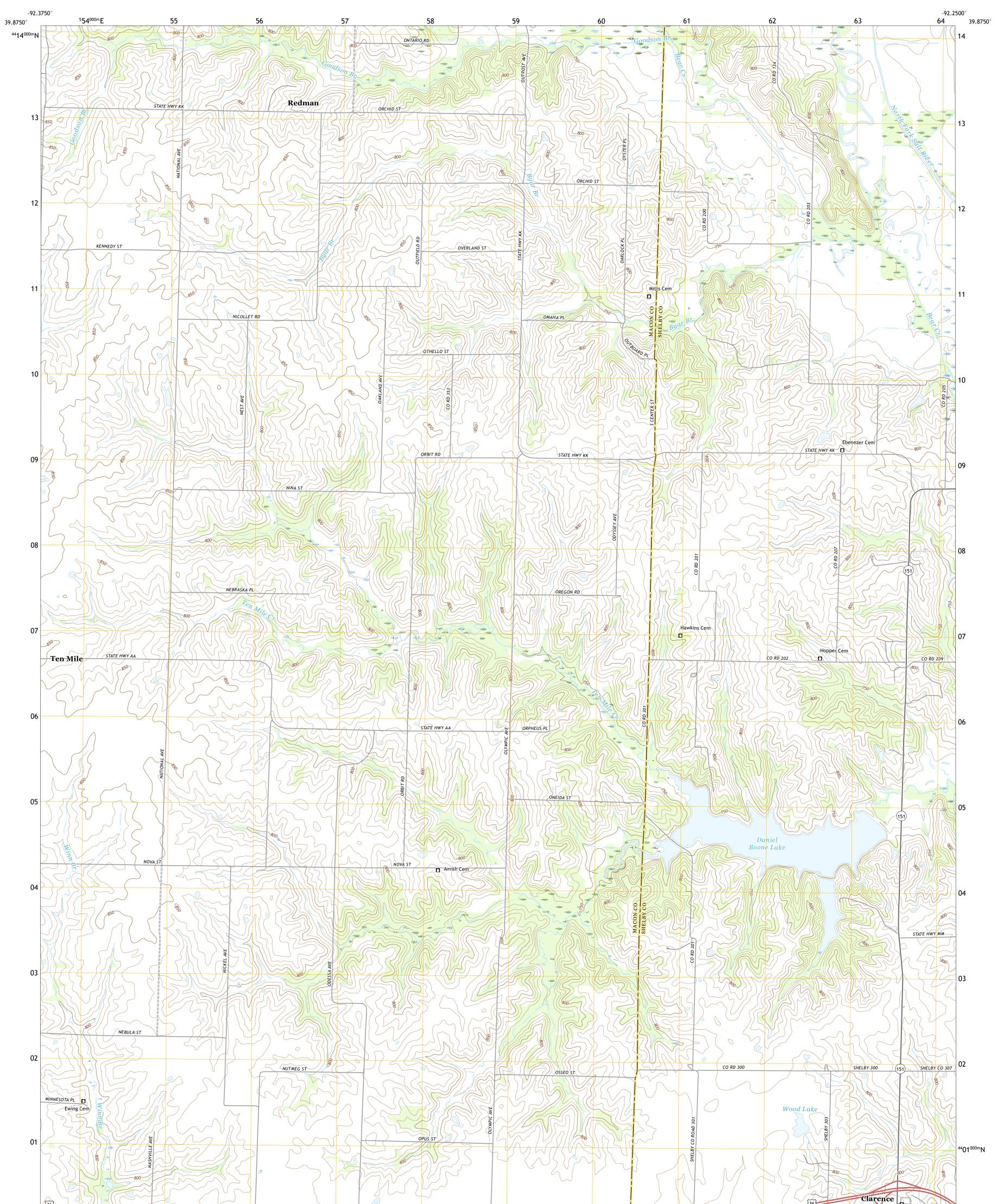
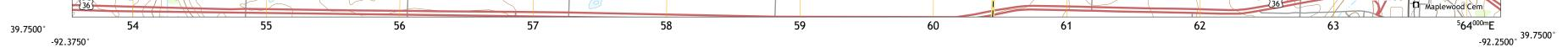


U.S. DEPARTMENT OF THE INTERIOR U.S. GEOLOGICAL SURVEY




REDMAN QUADRANGLE MISSOURI 7.5-MINUTE SERIES





Produced by the United States Geological Survey North American Datum of 1983 (NAD83) World Geodetic System of 1984 (WGS84). Projection and 1 000-meter grid:Universal Transverse Mercator, Zone 15S This map is not a legal document. Boundaries may be generalized for this map scale. Private lands within government reservations may not be shown. Obtain permission before entering private lands.

Imagery......NAIP, July 2020 - July 2020 Roads......GNIS, 1980 - 2021 Hydrography......GNIS, 1980 - 2021 Hydrography......National Hydrography Dataset, 2002 - 2018 Contours.....National Elevation Dataset, 2004 Boundaries.....Multiple sources; see metadata file 2018 - 2019 Public Land Survey System.....BLM, 2020 Wetlands.....BLM, 2020





REDMAN, MO

2021

