

State Route

Local Connector ____


Local Road

4WD

US Route

Secondary Hwy -

Interstate Route



YB

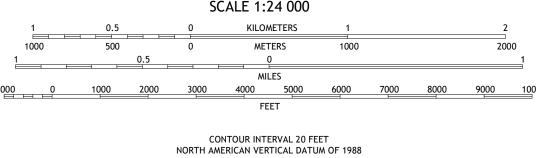
BG

Grid Zone Designation

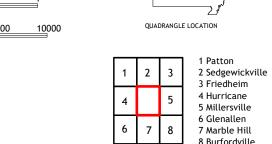
15S

16S

40°N



This map was produced to conform with the National Geospatial Program US Topo Product Standard.



MISSOURI