


Produced by the United States Geological Survey

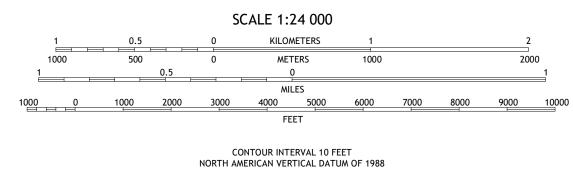
U.S. DEPARTMENT OF THE INTERIOR

U.S. GEOLOGICAL SURVEY



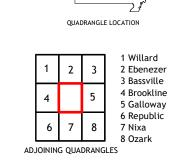
VB

Grid Zone Designal 15S



This map was produced to conform with the

National Geospatial Program US Topo Product Standard.



MISSOURI

Secondary Hwy

Interstate Route

Ramp