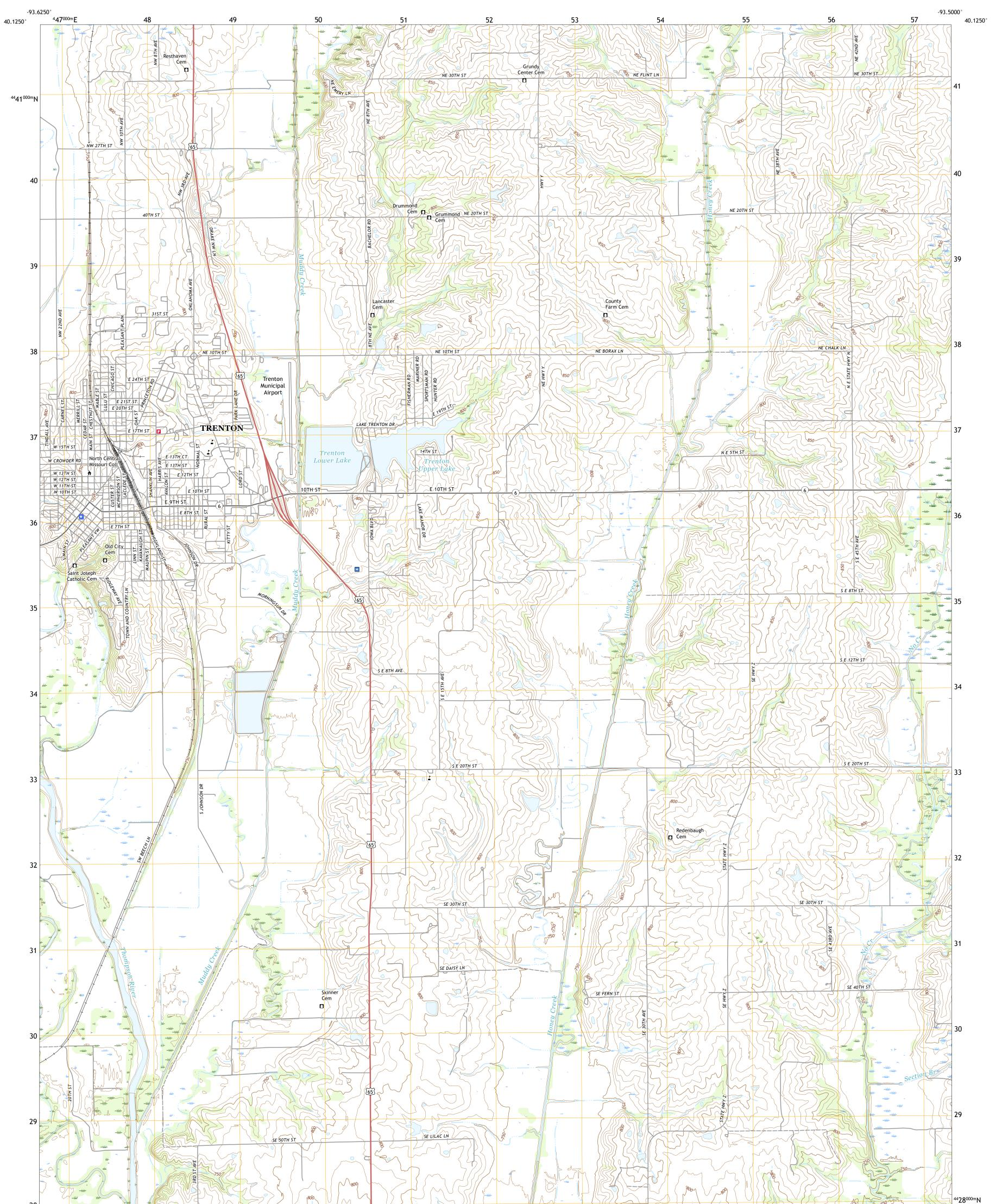
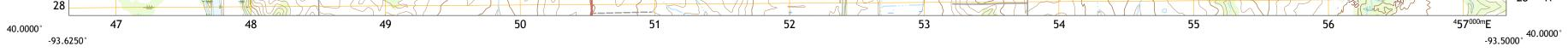


## U.S. DEPARTMENT OF THE INTERIOR U.S. GEOLOGICAL SURVEY



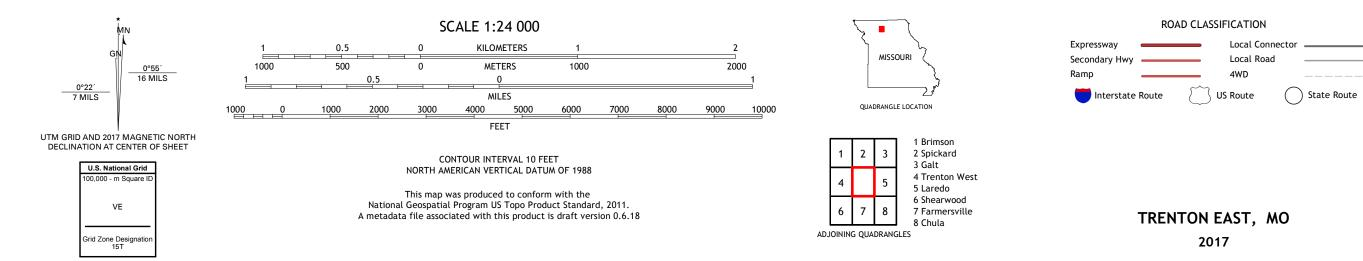
## TRENTON EAST QUADRANGLE MISSOURI - GRUNDY COUNTY 7.5-MINUTE SERIES





Produced by the United States Geological Survey North American Datum of 1983 (NAD83) World Geodetic System of 1984 (WGS84). Projection and 1 000-meter grid:Universal Transverse Mercator, Zone 15T\15S This map is not a legal document. Boundaries may be generalized for this map scale. Private lands within government reservations may not be shown. Obtain permission before entering private lands.

Imagery......NAIP, June 2016 - July 2016Roads.....U.S.Census Bureau, 2016Names......GNIS, 1980 - 2016Hydrography....National Hydrography Dataset, 2006 - 2016Contours.....National Hydrography Dataset, 2013 - 2016Boundaries.....Multiple sources; see metadata file 2014 - 2016Public Land Survey System......BLM, 2017Wetlands.....FWS National Wetlands Inventory 1983



## NSN. 7 6 4 3 0 1 6 3 7 4 7 0 1 NGA REF NO. US GS X 2 4 K 4 5 6 2 5