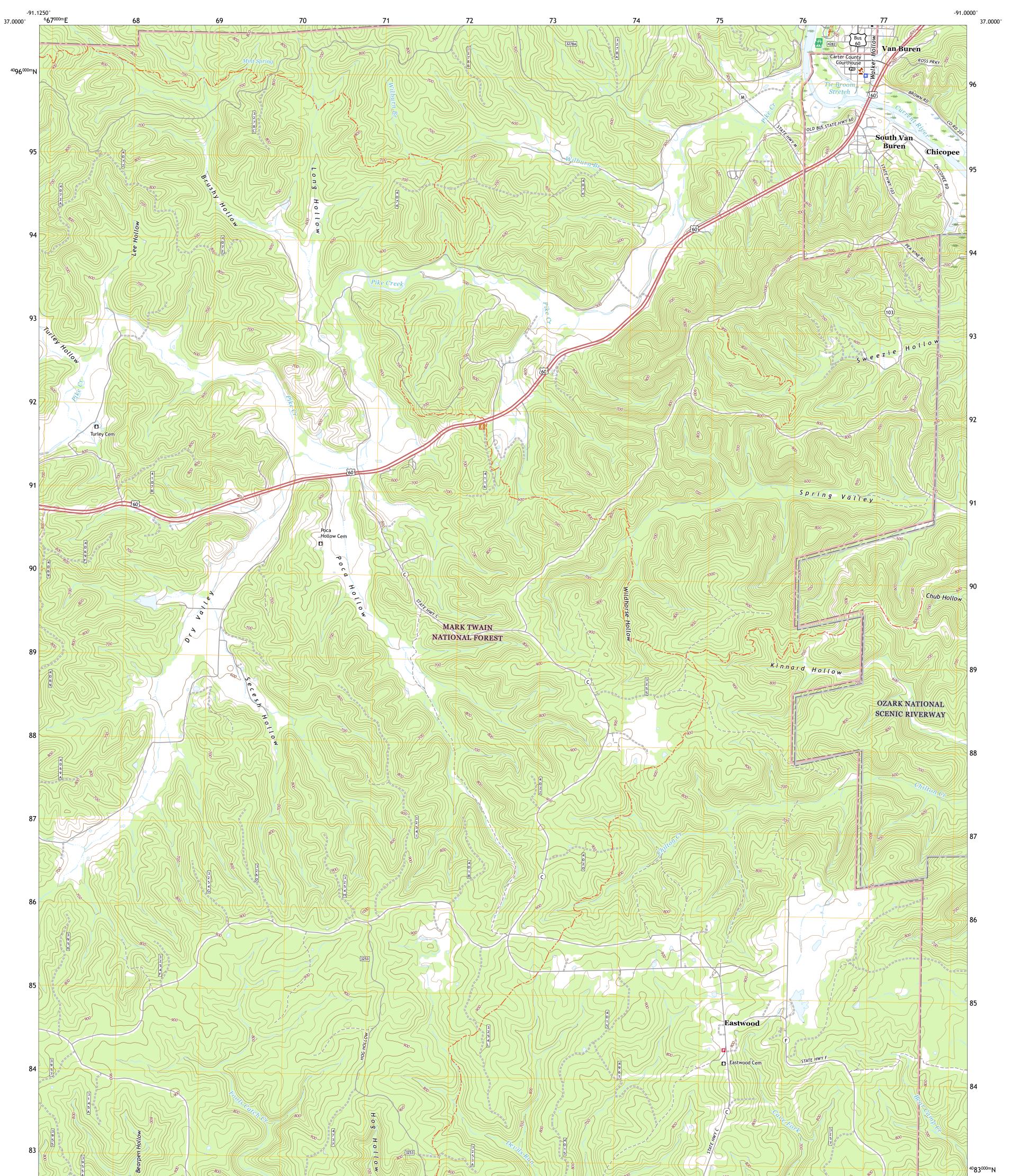


The National Map US Topo

POREST SERVICE

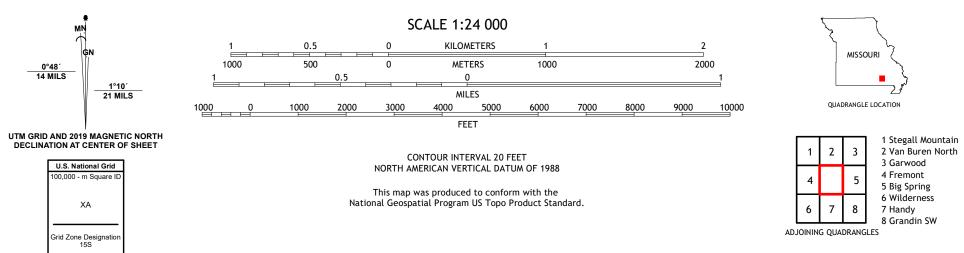
VAN BUREN SOUTH QUADRANGLE MISSOURI - CARTER COUNTY 7.5-MINUTE SERIES



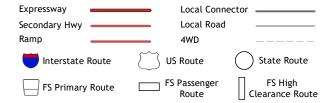


Produced by the United States Geological Survey North American Datum of 1983 (NAD83) World Geodetic System of 1984 (WGS84). Projection and 1 000-meter grid:Universal Transverse Mercator, Zone 15S This map is not a legal document. Boundaries may be generalized for this map scale. Private lands within government reservations may not be shown. Obtain permission before entering private lands.

Imagery......NAIP, July 2020 - July 2020 Roads......U.S. Census Bureau, 2016 - 2020 Roads within US Forest Service Lands.......FSTopo Data with limited Forest Service updates, 2014 - 2017 Names.......GNIS, 1980 - 2020 Hydrography......GNIS, 1980 - 2020 Hydrography Dataset, 2001 - 2019 Contours......National Hydrography Dataset, 2001 Boundaries......Multiple sources; see metadata file 2017 - 2020 Public Land Survey System.......BLM, 2020 Wetlands......FWS National Wetlands Inventory Not Available



ROAD CLASSIFICATION



Check with local Forest Service unit for current travel conditions and restrictions.

VAN BUREN SOUTH, MO

2021