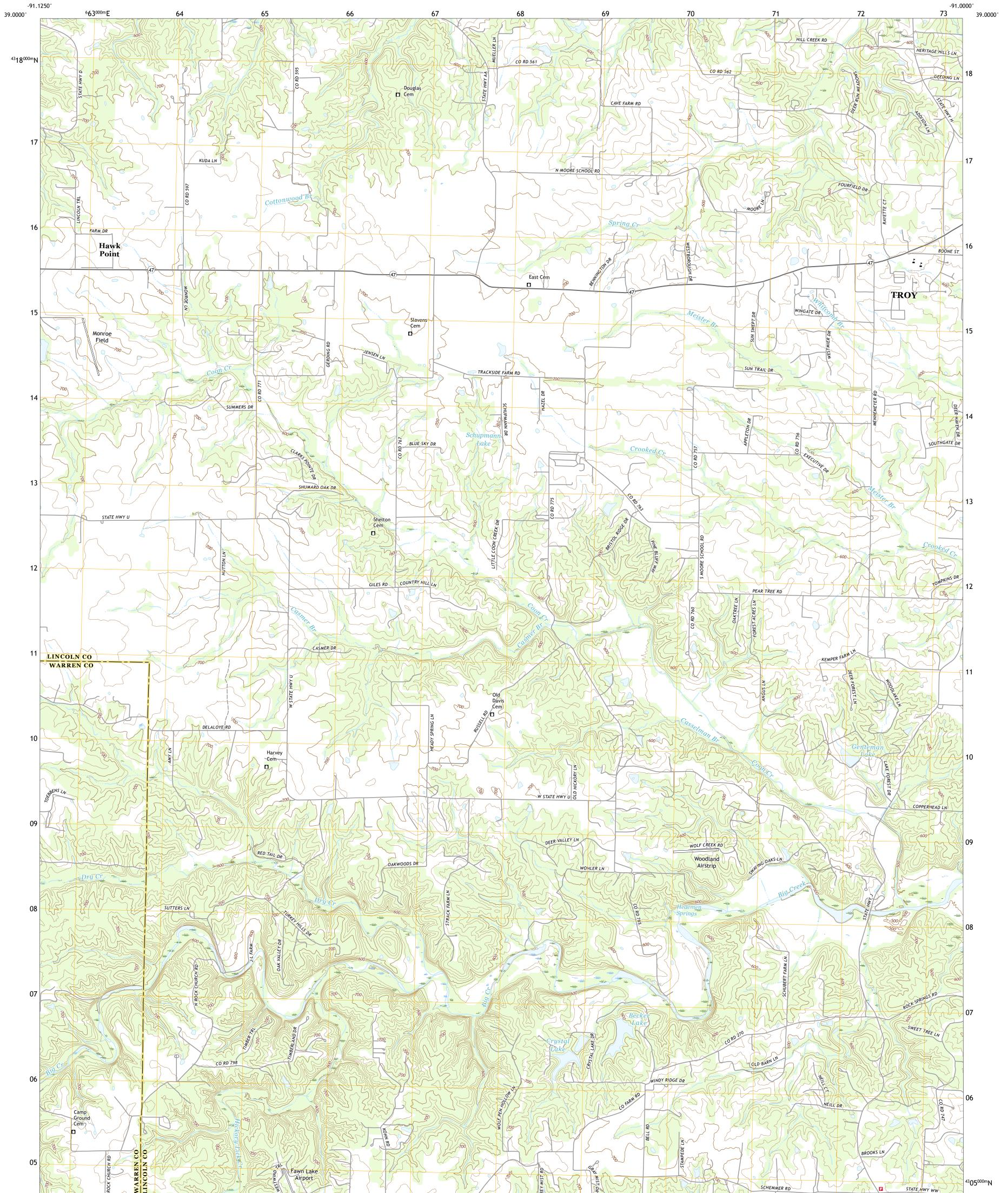
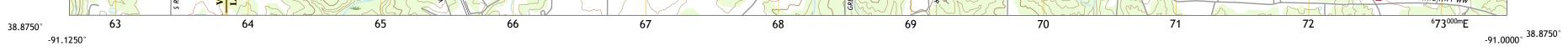


U.S. DEPARTMENT OF THE INTERIOR U.S. GEOLOGICAL SURVEY



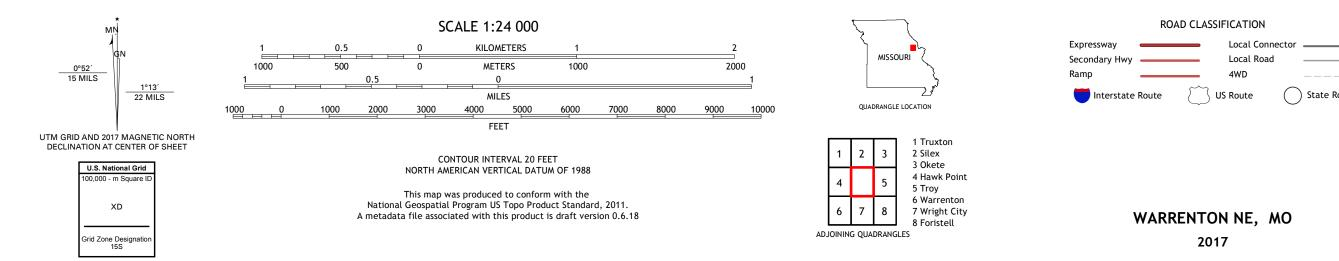
WARRENTON NE QUADRANGLE MISSOURI 7.5-MINUTE SERIES





Produced by the United States Geological Survey North American Datum of 1983 (NAD83) World Geodetic System of 1984 (WGS84). Projection and 1 000-meter grid:Universal Transverse Mercator, Zone 15S This map is not a legal document. Boundaries may be generalized for this map scale. Private lands within government reservations may not be shown. Obtain permission before entering private lands.

Imagery......NAIP, June 2016 - October 2016 Roads......NAIP, June 2016 - October 2016 Names......GNIS, 1980 - 2017 Hydrography......GNIS, 1980 - 2017 Contours.....National Hydrography Dataset, 2002 - 2015 Contours.....National Elevation Dataset, 2007 - 2013 Boundaries.....Multiple sources; see metadata file 2014 - 2016 Public Land Survey System......BLM, 2017 Wetlands......BLM, 2017



State Route