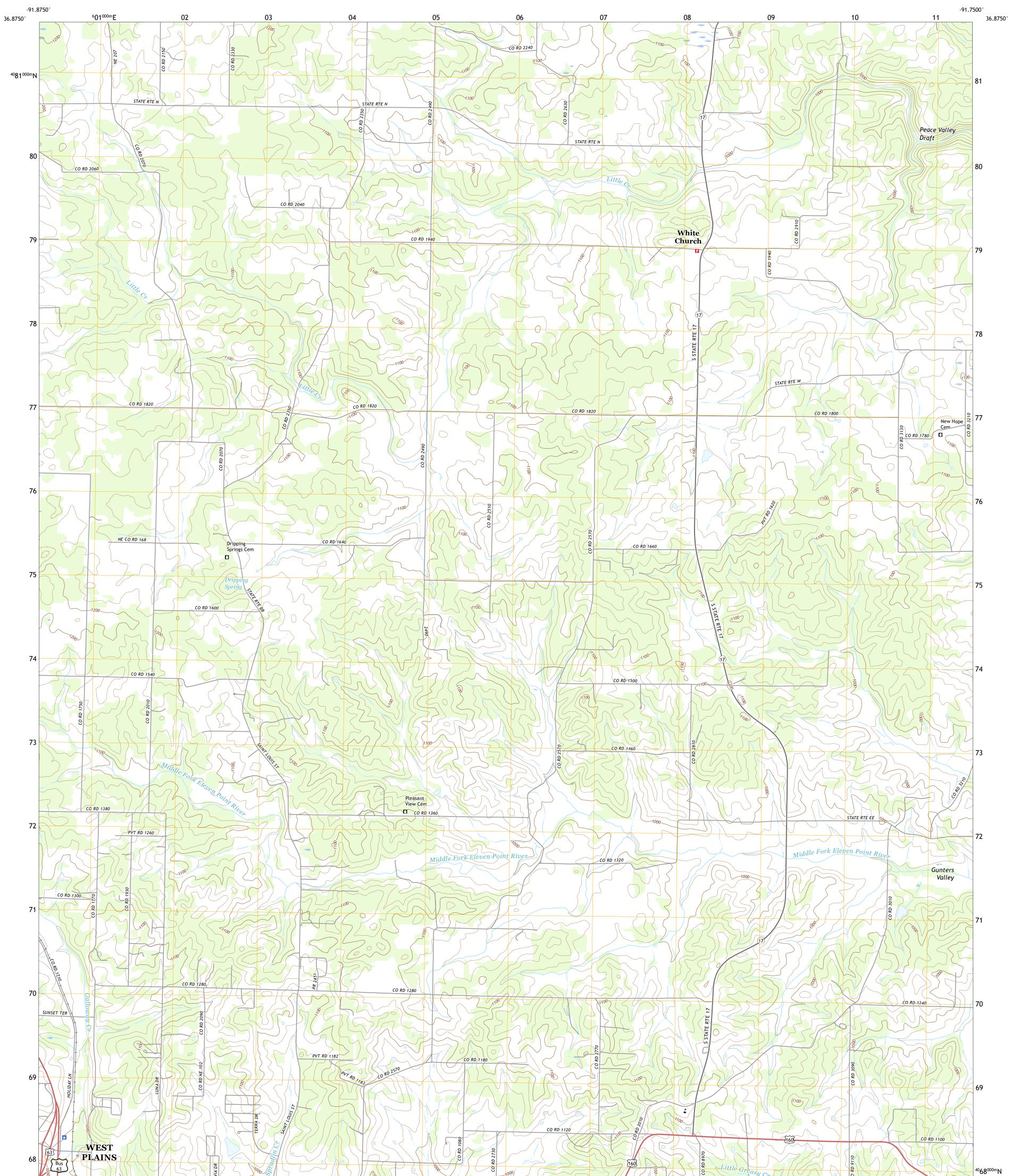
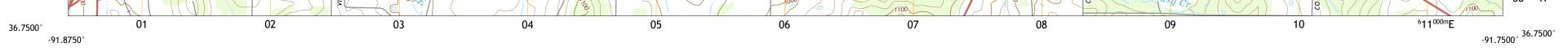


U.S. DEPARTMENT OF THE INTERIOR U.S. GEOLOGICAL SURVEY



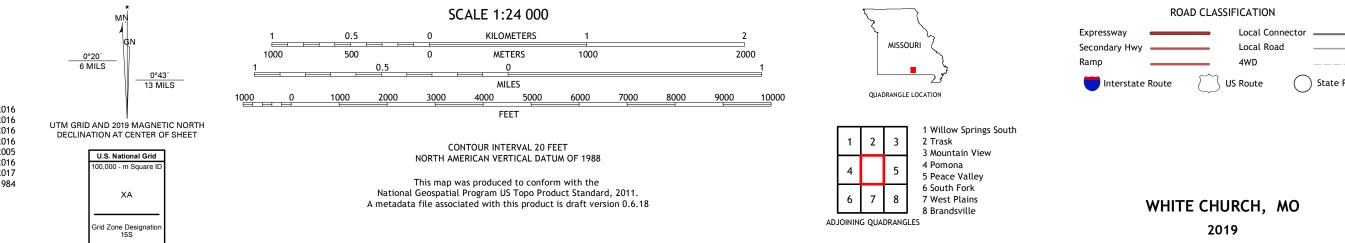
WHITE CHURCH QUADRANGLE MISSOURI - HOWELL COUNTY 7.5-MINUTE SERIES





Produced by the United States Geological Survey North American Datum of 1983 (NAD83) World Geodetic System of 1984 (WGS84). Projection and 1 000-meter grid:Universal Transverse Mercator, Zone 15S This map is not a legal document. Boundaries may be generalized for this map scale. Private lands within government reservations may not be shown. Obtain permission before entering private lands.

Imagery.... Roads..... Names..... Names.....Nation Hydrography.....Nation Contours..... Boundaries.....Multiple sources; Public Land Survey System...... Wetlands......FWS Nation National Wetlands Inventory 1984



NSN. 7643016374769 NGA REF NO. US GS X 24 K 48642

State Route