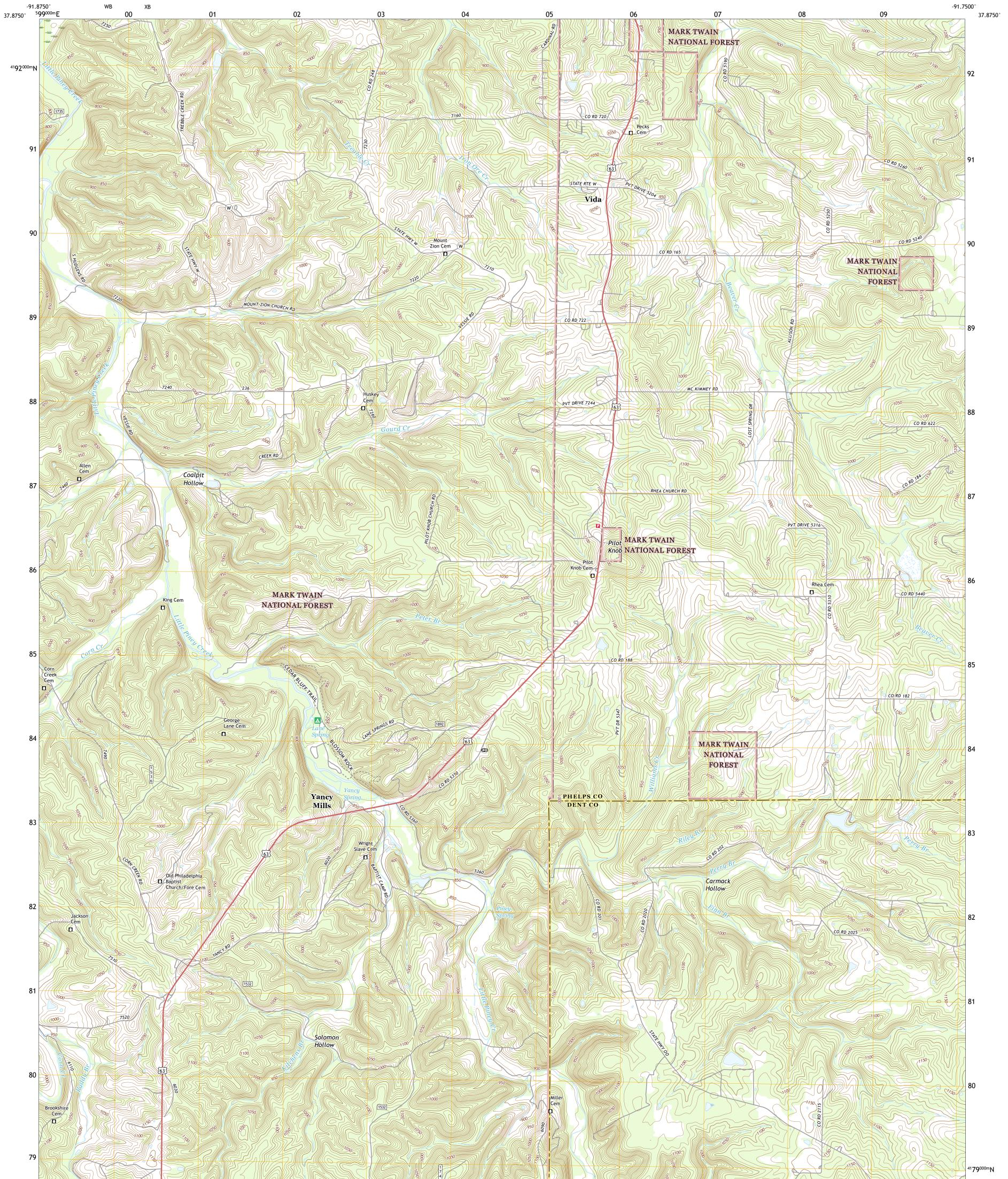


The National Map US Topo

USEST SEPARCE USEST SEPARCE

YANCY MILLS QUADRANGLE MISSOURI 7.5-MINUTE SERIES





Produced by the United States Geological Survey North American Datum of 1983 (NAD83) World Geodetic System of 1984 (WGS84). Projection and 1 000-meter grid:Universal Transverse Mercator, Zone 155 This map is not a legal document. Boundaries may be generalized for this map scale. Private lands within government reservations may not be shown. Obtain permission before entering private lands.

```
.....NAIP, June 2016 - October 2016
Imagery...
Roads.....
```

МŅ 1


0°13′ 4 MILS

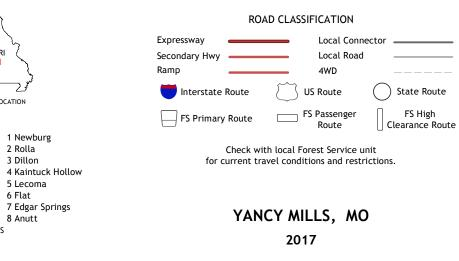
ĠN

00 - m Square

WB

Grid Zone Designat 15S





2

NSN. 7643016374804