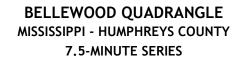
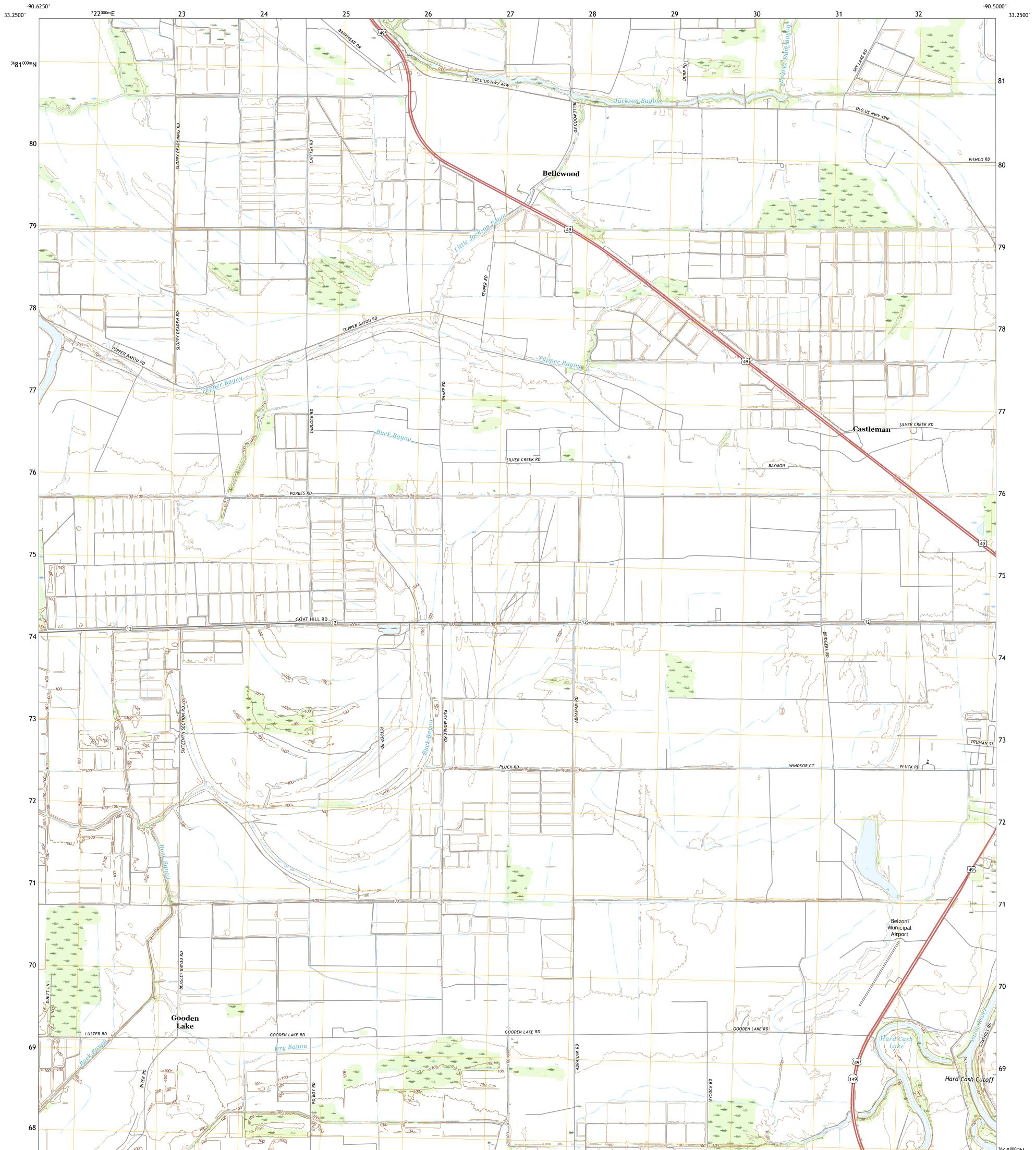


U.S. DEPARTMENT OF THE INTERIOR U.S. GEOLOGICAL SURVEY









Produced by the United States Geological Survey North American Datum of 1983 (NAD83) World Geodetic System of 1984 (WGS84). Projection and 1 000-meter grid:Universal Transverse Mercator, Zone 155 This map is not a legal document. Boundaries may be generalized for this map scale. Private lands within government reservations may not be shown. Obtain permission before entering private lands.

 Imagery......NAIP, June 2016 - October 2016

 Roads.....U.S.
 Census
 Bureau,
 2017

 Names......GNIS,
 1980

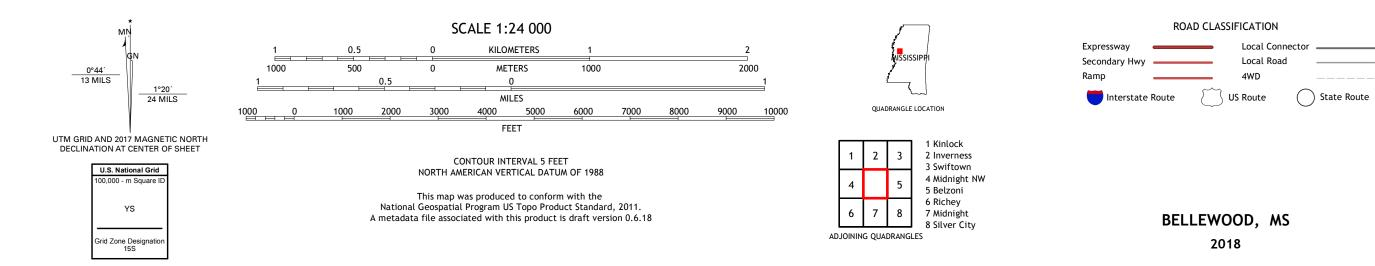
 Hydrography.....National Hydrography Dataset,
 2004 - 2018

 Contours.....National Elevation Dataset,
 2013

 Boundaries......Multiple sources;
 see metadata file
 2014 - 2016

 Public Land Survey System.......BLM,
 2017

 Wetlands......FWS National Wetlands
 Inventory
 1974 - 2006



NSN. 764301637483207 NGA REF NO. US GS X 24 K 3 2 0 7