

7**03** 2 130 000 FEET 704 705


<u>1° 8′</u> 20 MILS

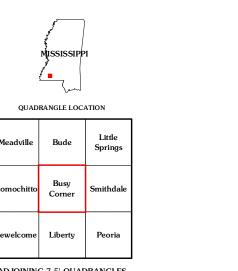
YQ

Produced by the United States Geological Survey North American Datum of 1983 (NAD83) World Geodetic System of 1984 (WGS84). Projection and 1 000-meter grid: Universal Transverse Mercator, Zone 15R 10 000-foot ticks: Mississippi Coordinate System of 1983 (west zone)

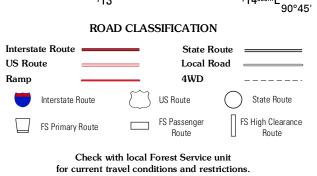
90°52'30"

...NAIP, June 2010 - August 2010 .....©2006-2011 TomTom Imagery. Roads.... Roads within US Forest Service Lands......FSTopo Data Names..... Hydrography.. .....National Hydrography Dataset, 2010 .....National Elevation Dataset, 2008 ....Census, IBWC, IBC, USGS, 1972 - 2010 Contours..... Boundaries...





712



713

d 31°15'

7**14**000m

BUSY CORNER, MS 2012

ADJOINING 7.5' QUADRANGLES