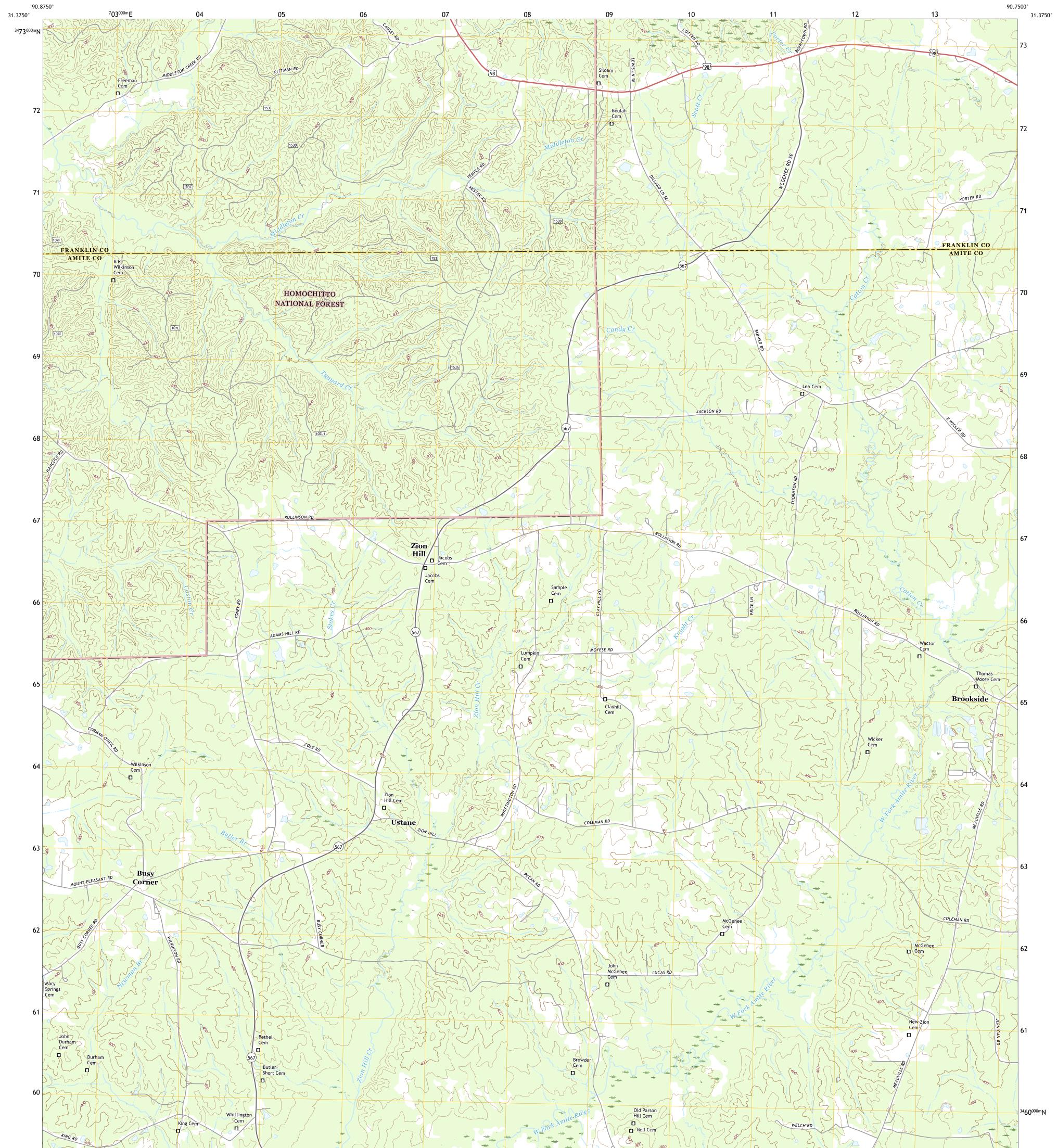


## U.S. DEPARTMENT OF THE INTERIOR U.S. GEOLOGICAL SURVEY



UTS STRIKE

BUSY CORNER QUADRANGLE MISSISSIPPI 7.5-MINUTE SERIES



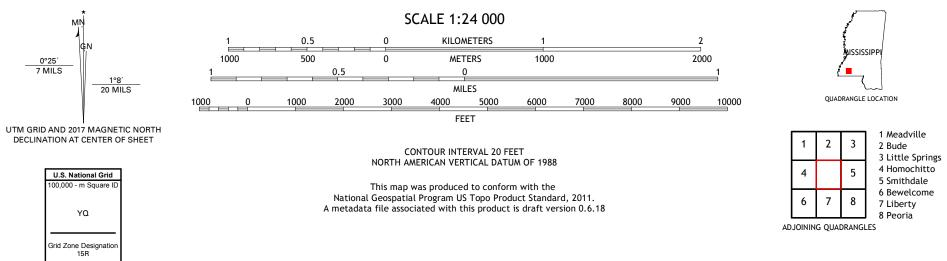


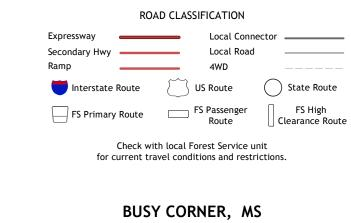
Produced by the United States Geological Survey North American Datum of 1983 (NAD83) World Geodetic System of 1984 (WGS84). Projection and 1 000-meter grid:Universal Transverse Mercator, Zone 15R This map is not a legal document. Boundaries may be generalized for this map scale. Private lands within government reservations may not be shown. Obtain permission before entering private lands.

.....NAIP, June 2016 - October 2016 Imagery... Roads..... ImageryNAIP, June 2016 - October 2016RoadsU.S. Census Bureau, 2017Roads within US Forest Service LandsFSTopo Datawith limited Forest Service updates, 2015 - 2017NamesGNIS, 1980 - 2016HydrographyNational Hydrography Dataset, 2004 - 2017ContoursNational Elevation Dataset, 2017BoundariesMultiple sources; see metadata file 2017Public Land Survey SystemBLM, 2017WetlandsInventory 1974 - 1982 мŅ

0°25′ 7 MILS

ĢΝ





2018

