
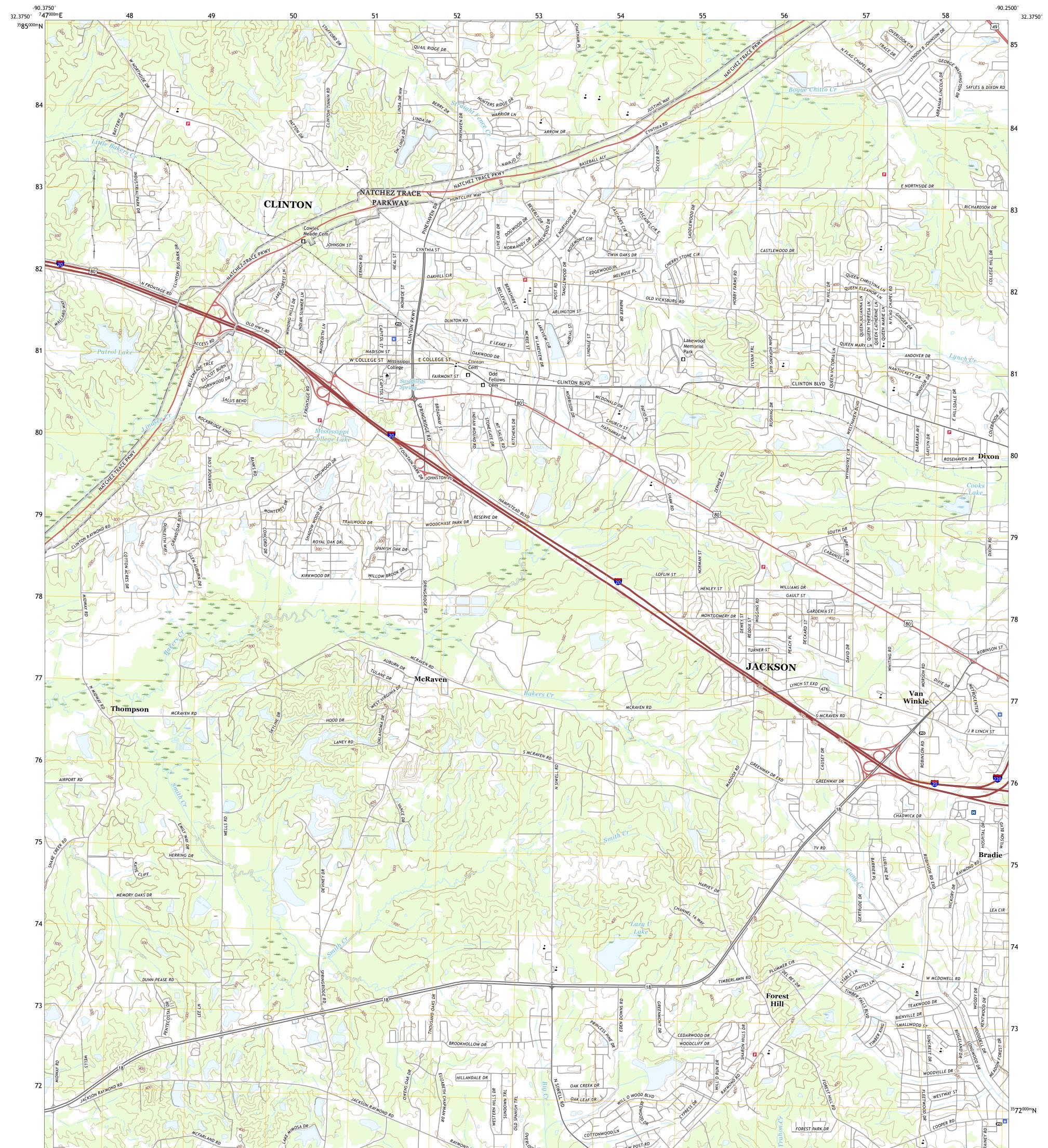


U.S. DEPARTMENT OF THE INTERIOR U.S. GEOLOGICAL SURVEY



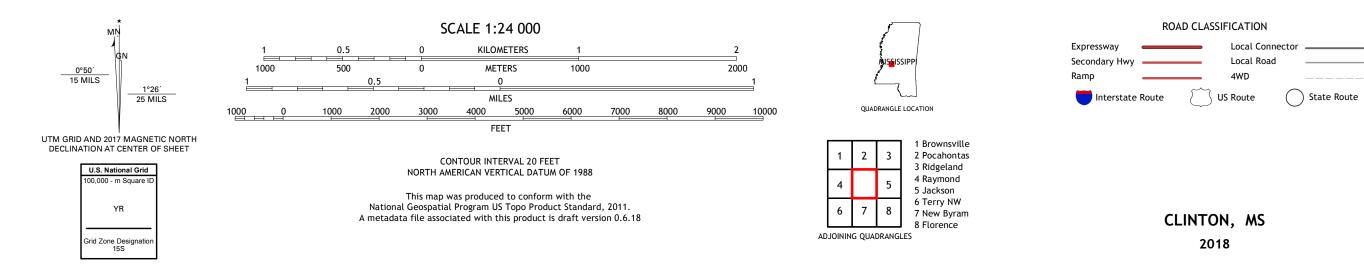






Produced by the United States Geological Survey North American Datum of 1983 (NAD83) World Geodetic System of 1984 (WGS84). Projection and 1 000-meter grid:Universal Transverse Mercator, Zone 15S This map is not a legal document. Boundaries may be generalized for this map scale. Private lands within government reservations may not be shown. Obtain permission before entering private lands.

Imagery......NAIP, August 2016 - October 2016Roads......U.S.CensusNames......GNIS, 1980 - 2017Hydrography.National Hydrography Dataset, 2004 - 2017Contours.....National ElevationDataset, 2017Boundaries.....Multiple sources; seemetadata file 2014 - 2016PublicLandSurveySystem......BLM, 2017Wetlands......FWSNationalWetlandsInventory1974 - 2004



NSN. 7 6 4 3 0 1 6 3 7 4 9 4 1 NGA REF NO. US GS X 2 4 K 9 2 0 5