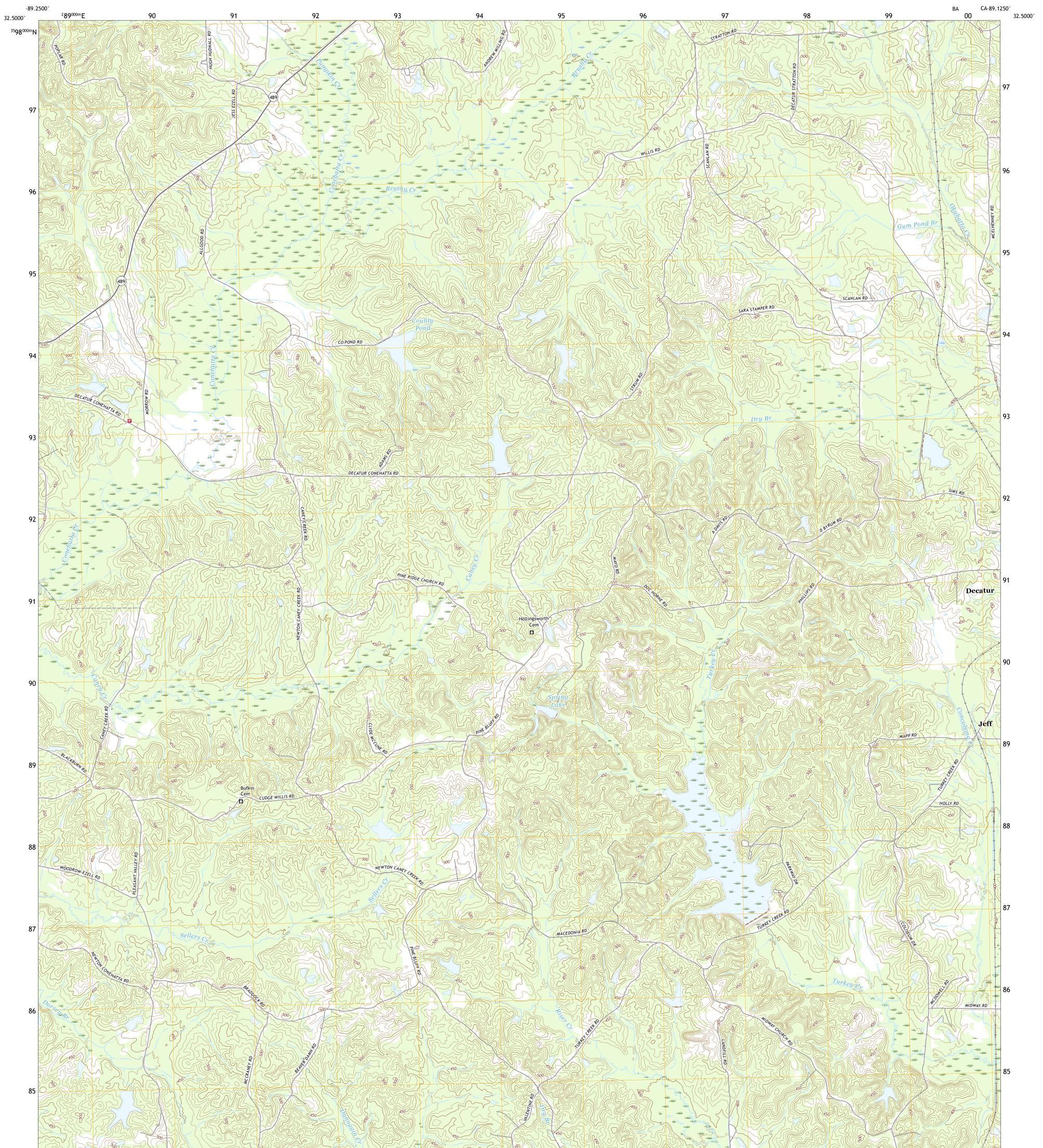
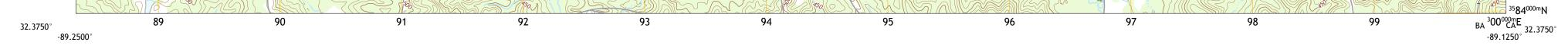


U.S. DEPARTMENT OF THE INTERIOR U.S. GEOLOGICAL SURVEY




DECATUR NW QUADRANGLE MISSISSIPPI - NEWTON COUNTY 7.5-MINUTE SERIES





Produced by the United States Geological Survey North American Datum of 1983 (NAD83) World Geodetic System of 1984 (WGS84). Projection and 1 000-meter grid:Universal Transverse Mercator, Zone 16S This map is not a legal document. Boundaries may be generalized for this map scale. Private lands within government reservations may not be shown. Obtain permission before entering private lands.

Imagery......NAIP, September 2016 - October 2016Roads......U.S.CensusBureau,2017Names......GNIS, 1980 - 2016Hydrography.....NationalHydrography Dataset,2004 - 2017Contours.....NationalElevationDataset,2014Boundaries......Multiplesources; seemetadatafile2014 - 2016PublicLandSurveySystem.......BLM,2017Wetlands......FWSNationalWetlandsInventory1980





Local Connector

State Route

Local Road

4WD