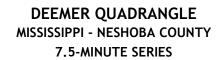
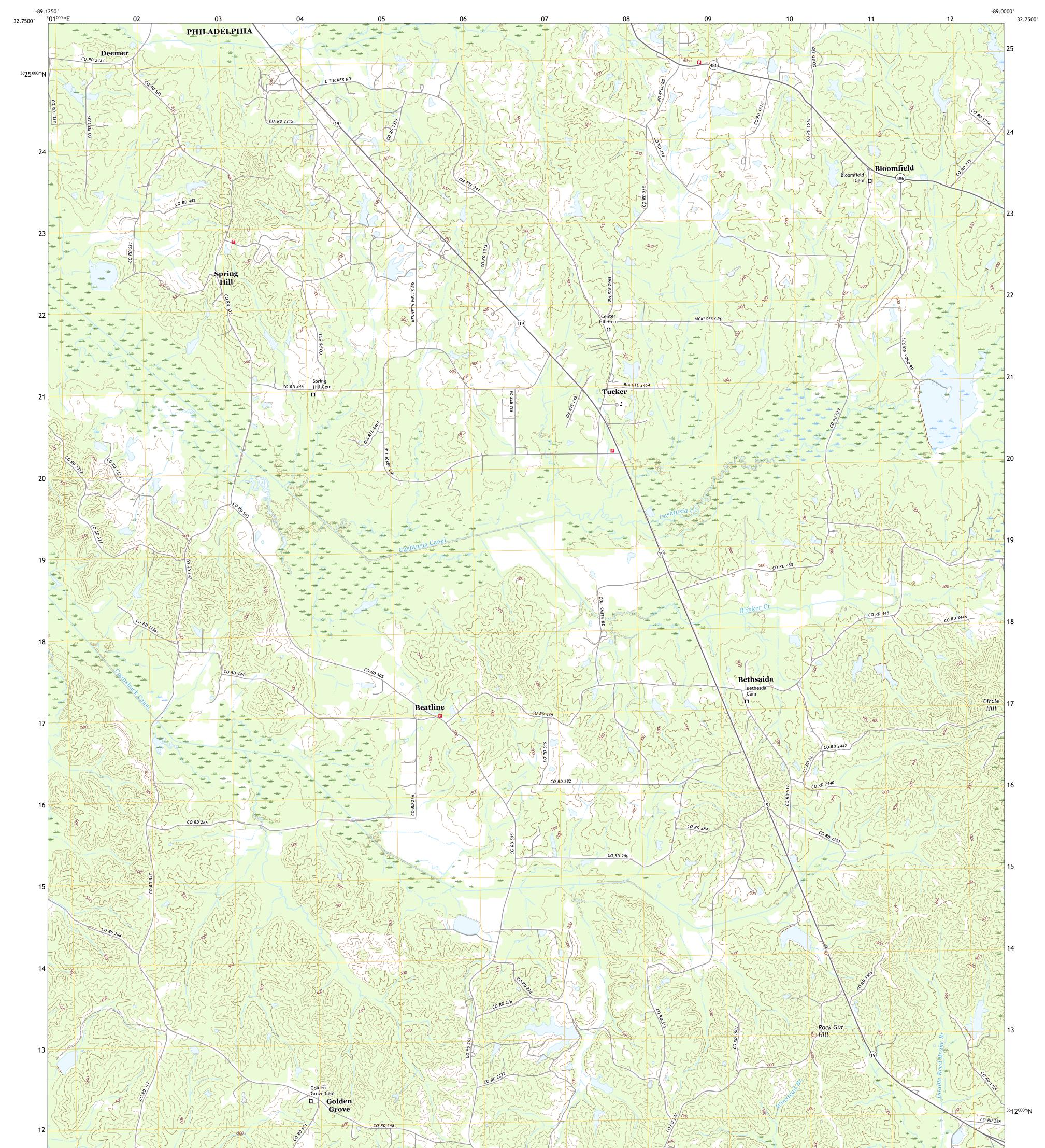


U.S. DEPARTMENT OF THE INTERIOR U.S. GEOLOGICAL SURVEY



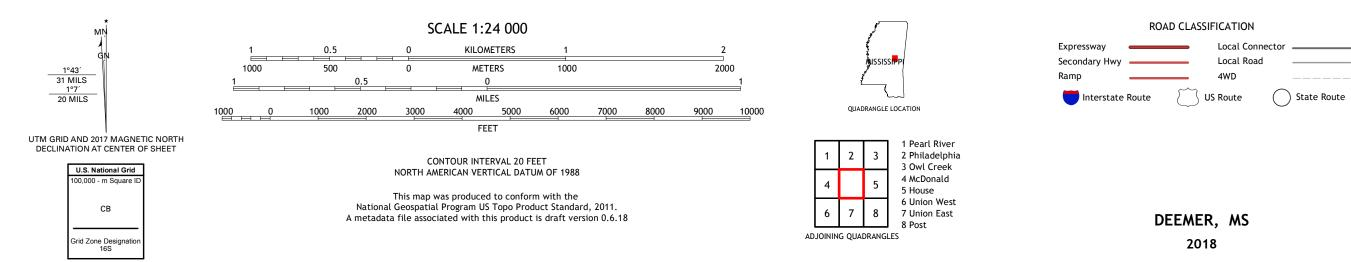






Produced by the United States Geological Survey North American Datum of 1983 (NAD83) World Geodetic System of 1984 (WGS84). Projection and 1 000-meter grid:Universal Transverse Mercator, Zone 165 This map is not a legal document. Boundaries may be generalized for this map scale. Private lands within government reservations may not be shown. Obtain permission before entering private lands.

ImageryNAIP, September 2016 - October 2016RoadsU.S.CensusBureau,2017NamesGNIS, 1980 - 2017HydrographyNationalHydrographyDataset,2002ContoursNationalElevationDataset,2014BoundariesMultiple sources; seemetadata file2014 - 2016PublicLandSurveySystemBLM,2017WetlandsInventory1980



NSN. 7643016374K11679 NGA REF NO. USGSX24K11679