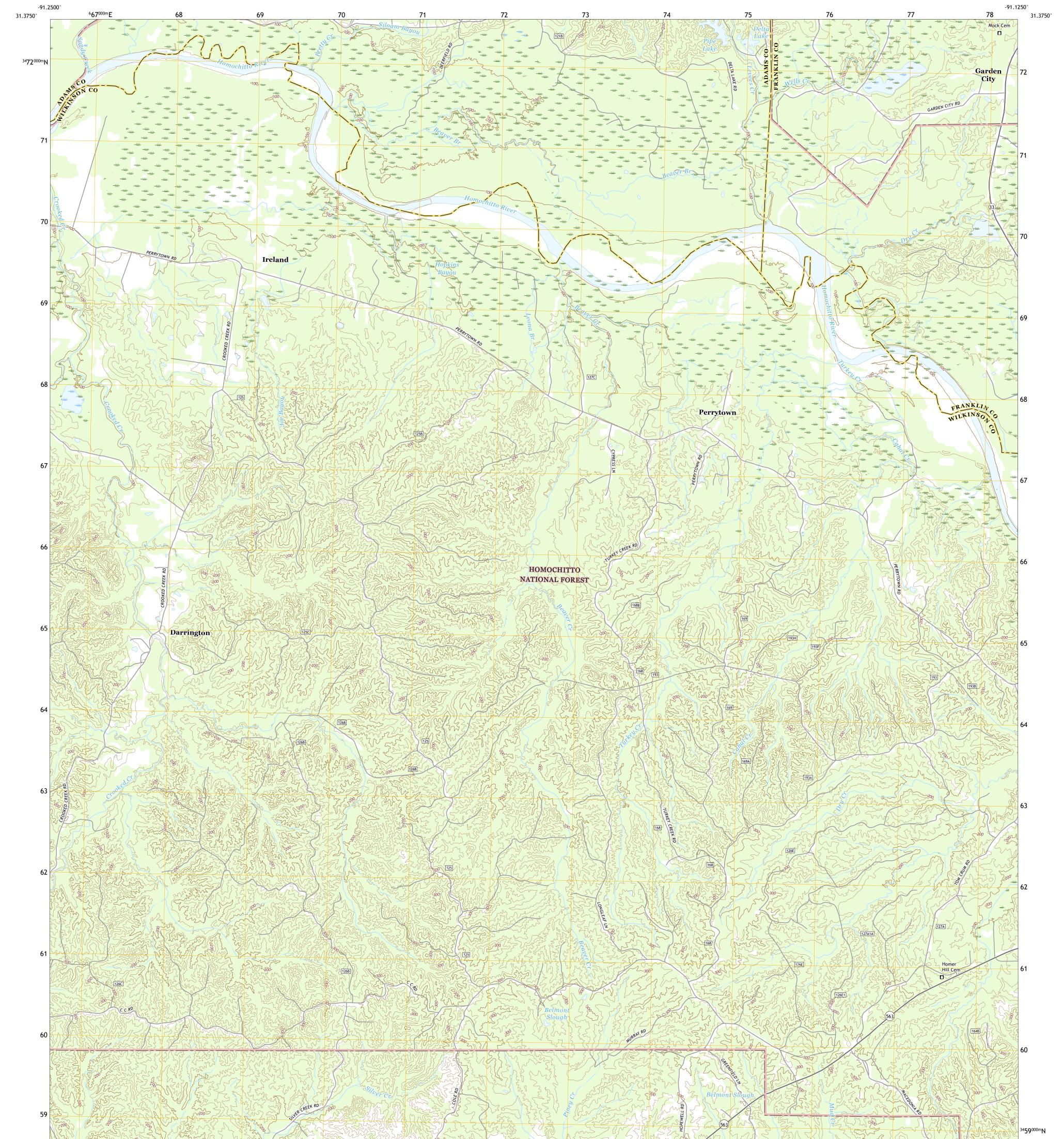


GARDEN CITY QUADRANGLE MISSISSIPPI 7.5-MINUTE SERIES





Produced by the United States Geological Survey North American Datum of 1983 (NAD83) World Geodetic System of 1984 (WGS84). Projection and 1 000-meter grid:Universal Transverse Mercator, Zone 15R This map is not a legal document. Boundaries may be generalized for this map scale. Private lands within government reservations may not be shown. Obtain permission before entering private lands.


Imagery......NAIP, June 2016 - October 2016 Roads.....U.S. Census Bureau, 2017 Roads within US Forest Service Lands.......FSTopo Data with limited Forest Service updates, 2015 - 2017 Names......GNIS, 1980 - 2016 Hydrography......GNIS, 1980 - 2016 Hydrography.....National Hydrography Dataset, 2004 - 2018 Contours.....Multiple sources; see metadata file 2014 - 2016 Public Land Survey System......BLM, 2017 Wetlands......BLM, 2017

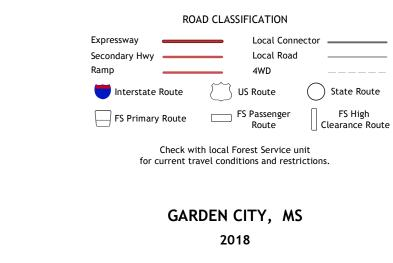
МŅ 1

0°10′ 3 MILS

ĠN

XQ





1 Kingston 2 Jeannette

3 Knoxville

4 Doloroso

5 Crosby 6 Laneheart

7 Wilkinson

8 Gloster

NSN. 7 6 4 3 0 1 6 3 7 5 0 4 5 NGA REF NO. US GS X 2 4 K 1 6 7 8 4