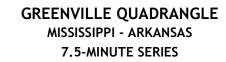
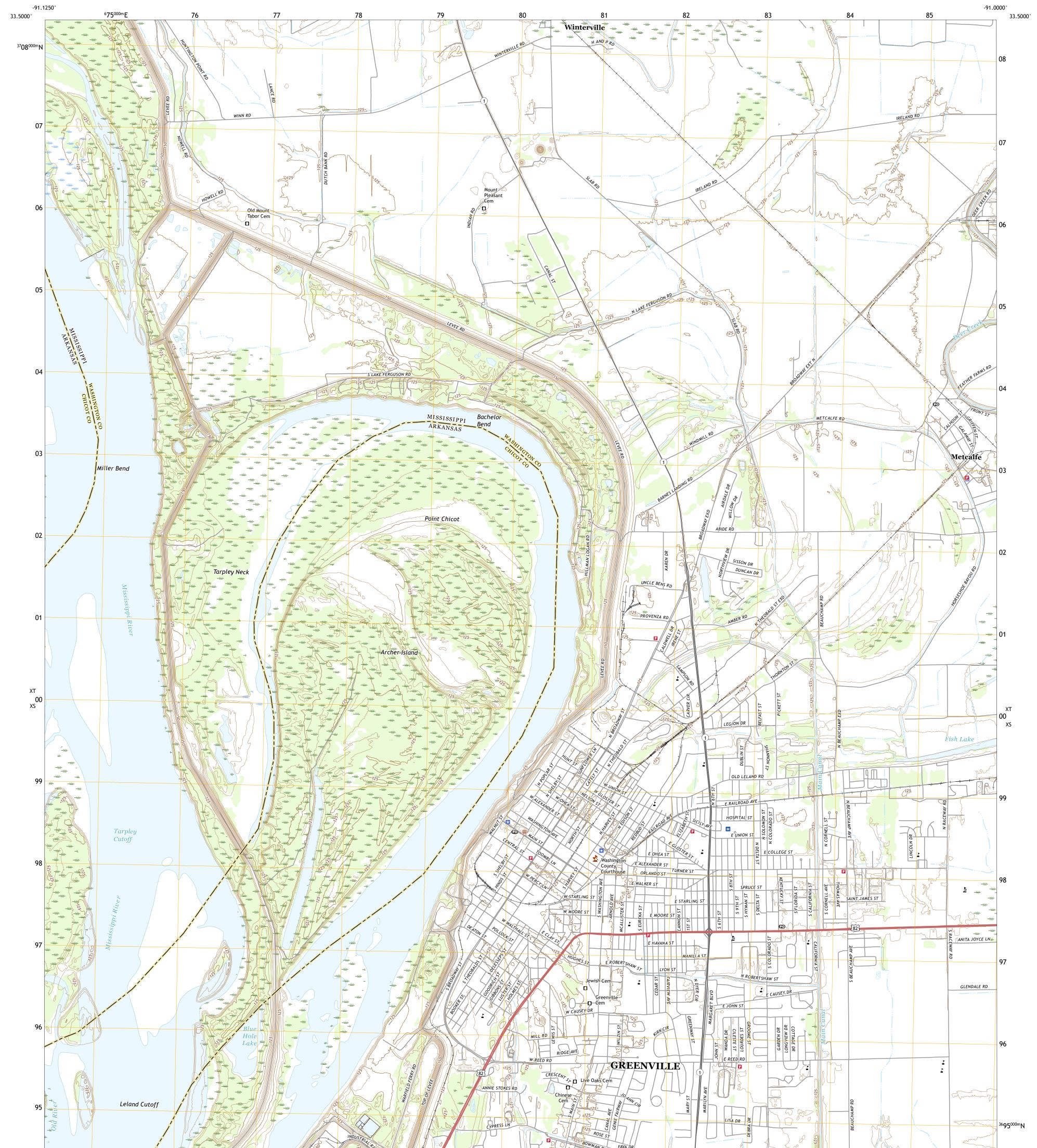


U.S. DEPARTMENT OF THE INTERIOR

U.S. GEOLOGICAL SURVEY

## The National Map US Topo

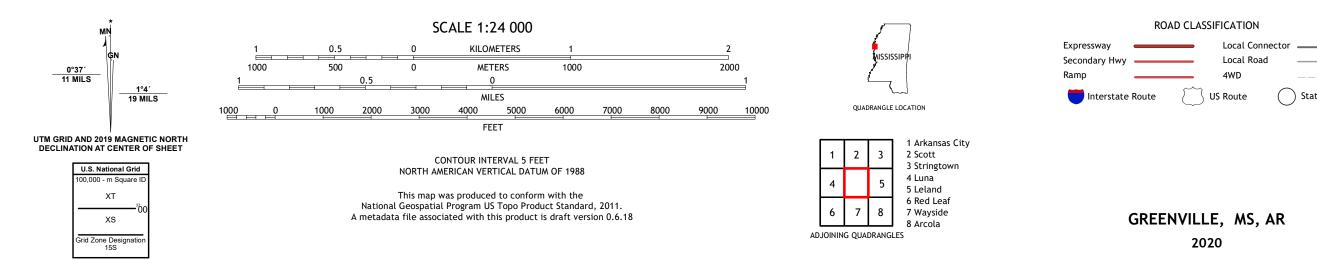






Produced by the United States Geological Survey North American Datum of 1983 (NAD83) World Geodetic System of 1984 (WGS84). Projection and 1 000-meter grid: Universal Transverse Mercator, Zone 15S This map is not a legal document. Boundaries may be generalized for this map scale. Private lands within government reservations may not be shown. Obtain permission before entering private lands.

Wetlands.....FWS National Wetlands Inventory 1974



## NSN. 7 6 4 3 0 1 6 3 7 5 0 6 1 NGA REF NO. US GS X 2 4 K 1 8 4 4 6

State Route