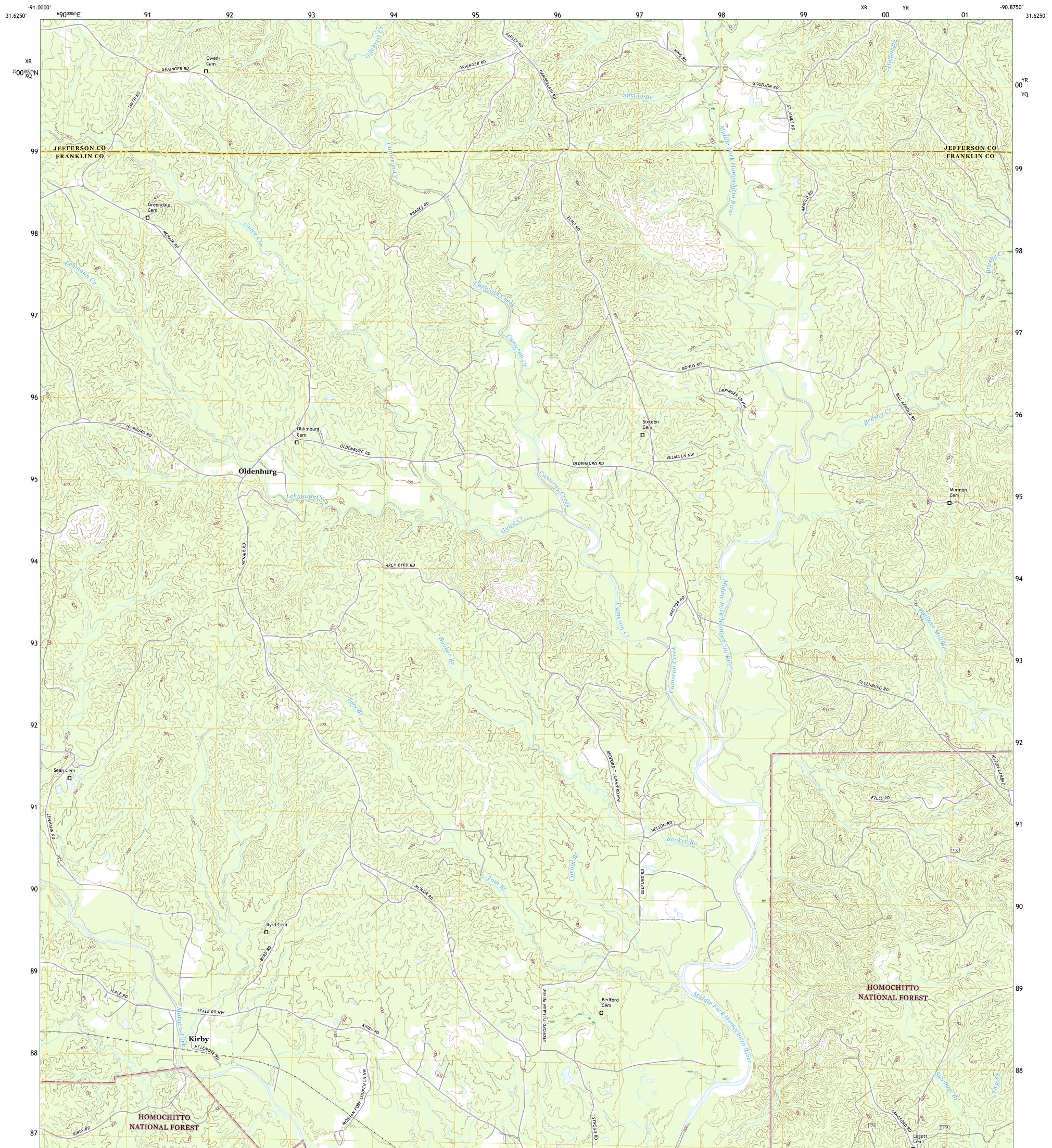


U.S. DEPARTMENT OF THE INTERIOR U.S. GEOLOGICAL SURVEY



UTS STREET

KIRBY QUADRANGLE MISSISSIPPI 7.5-MINUTE SERIES





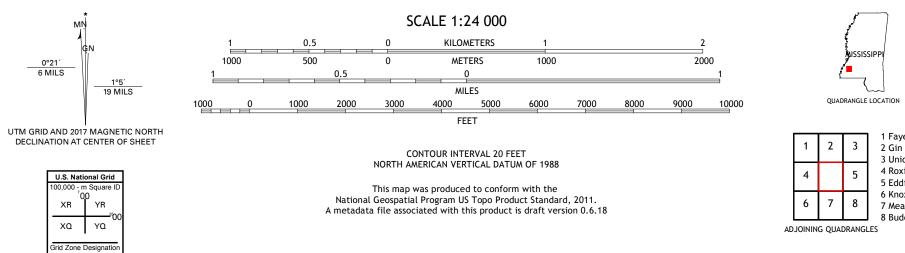
Produced by the United States Geological Survey North American Datum of 1983 (NAD83) World Geodetic System of 1984 (WGS84). Projection and 1 000-meter grid:Universal Transverse Mercator, Zone 15R This map is not a legal document. Boundaries may be generalized for this map scale. Private lands within government reservations may not be shown. Obtain permission before entering private lands.

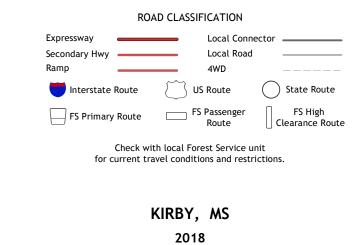
мŃ

Grid Zone Designat 15R

0°21′ 6 MILS

ĢΝ





1 Fayette 2 Gin Branch

4 Roxie

8 Bude

5 Eddiceton

6 Knoxville

7 Meadville

3 Union Church

