
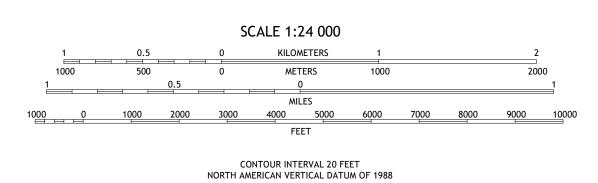


33.6250°

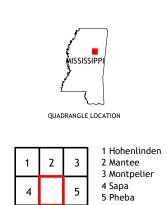


CC

Grid Zone Designation



This map was produced to conform with the National Geospatial Program US Topo Product Standard, 2011. A metadata file associated with this product is draft version 0.6.18



ADJOINING QUADRANGLES

6 Reform 7 Double Springs

8 Longview



 $\textbf{-89.0000}^{\circ}$

33.6250°