




Produced by the United States Geological Survey

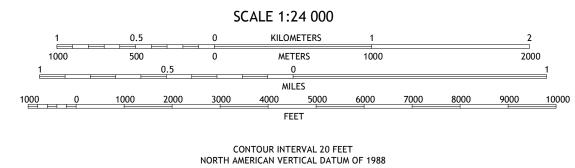
North American Datum of 1983 (NAD83) World Geodetic System of 1984 (WGS84). Projection and 1 000-meter grid:Universal Transverse Mercator, Zone 16S

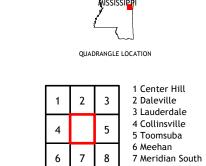
This map is not a legal document. Boundaries may be



CA

Grid Zone Designation 16S





8 Vimville

