




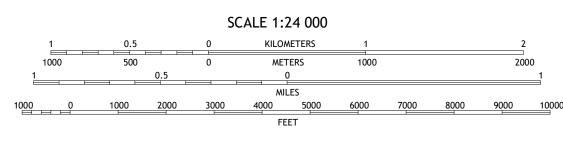
Produced by the United States Geological Survey North American Datum of 1983 (NAD83) World Geodetic System of 1984 (WGS84). Projection and 1 000-meter grid:Universal Transverse Mercator, Zone 16R This map is not a legal document. Boundaries may be generalized for this map scale. Private lands within government reservations may not be shown. Obtain permission before entering private lands. ......NAIP, December 2020
U.S. Census Bureau, 2017
.....GNIS, 1980 - 2020 Imagery.... Roads..... Names..... Hydrography.......National Hydrography Dataset, 2002 - 2018
Contours......National Elevation Dataset, 2018
Boundaries......Multiple sources; see metadata file 2018 - 2019
Public Land Survey System.......BLM, 2017
Wetlands.....FWS National Wetlands Inventory Not Available



U.S. National Grid 100,000 - m Square ID

CU

Grid Zone Designati 16R

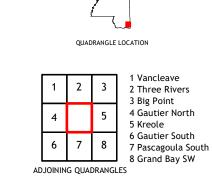


CONTOUR INTERVAL 5 FEET

NORTH AMERICAN VERTICAL DATUM OF 1988

This map was produced to conform with the National Geospatial Program US Topo Product Standard, 2011.

A metadata file associated with this product is draft version 0.6.18



Secondary Hwy -

Interstate Route

ROAD CLASSIFICATION

US Route

Local Road

State Route

4WD