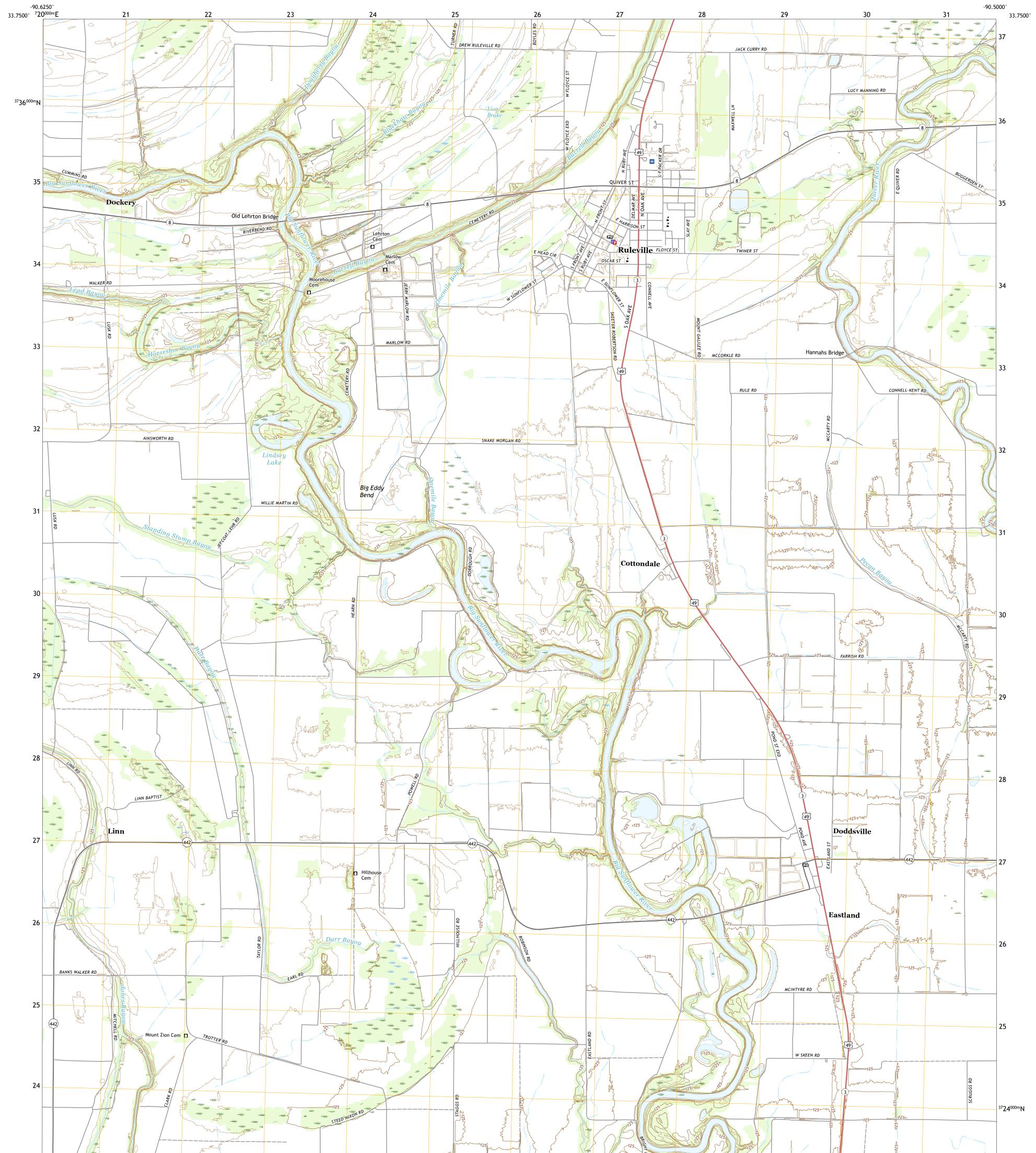



U.S. DEPARTMENT OF THE INTERIOR U.S. GEOLOGICAL SURVEY



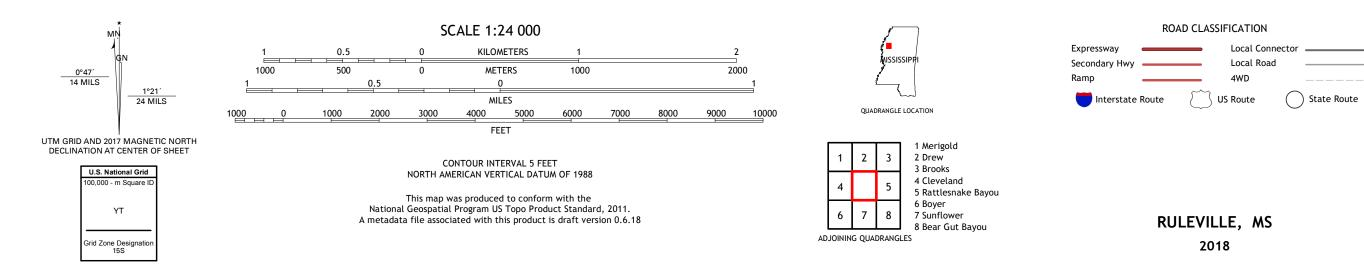
RULEVILLE QUADRANGLE MISSISSIPPI - SUNFLOWER COUNTY 7.5-MINUTE SERIES





Produced by the United States Geological Survey North American Datum of 1983 (NAD83) World Geodetic System of 1984 (WGS84). Projection and 1 000-meter grid:Universal Transverse Mercator, Zone 15S This map is not a legal document. Boundaries may be generalized for this map scale. Private lands within government reservations may not be shown. Obtain permission before entering private lands.

Imagery......NAIP, June 2016 - October 2016Roads......U.S.CensusBureau, 2017Names......GNIS, 1980 - 2017Hydrography.....National Hydrography Dataset, 2004 - 2017Contours.....National Elevation Dataset, 2013Boundaries.....Multiple sources; see metadata file 2014 - 2016Public Land Survey System......BLM, 2017Wetlands.....FWS National Wetlands Inventory 1974



NSN. 7 6 4 3 0 1 6 3 7 5 3 9 4 NGA REF NO. US GS X 2 4 K 3 8 9 1 7