
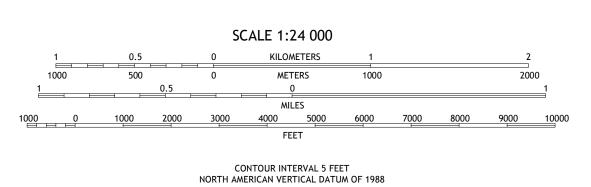


34.1250°

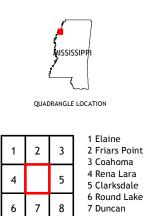
-90.7500°



Grid Zone Designation

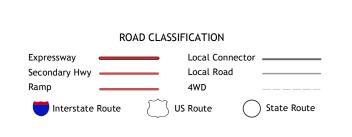


This map was produced to conform with the National Geospatial Program US Topo Product Standard, 2011. A metadata file associated with this product is draft version 0.6.18



ADJOINING QUADRANGLES

8 Mattson



⁷19^{000m}E

-90.6250° 34.1250°