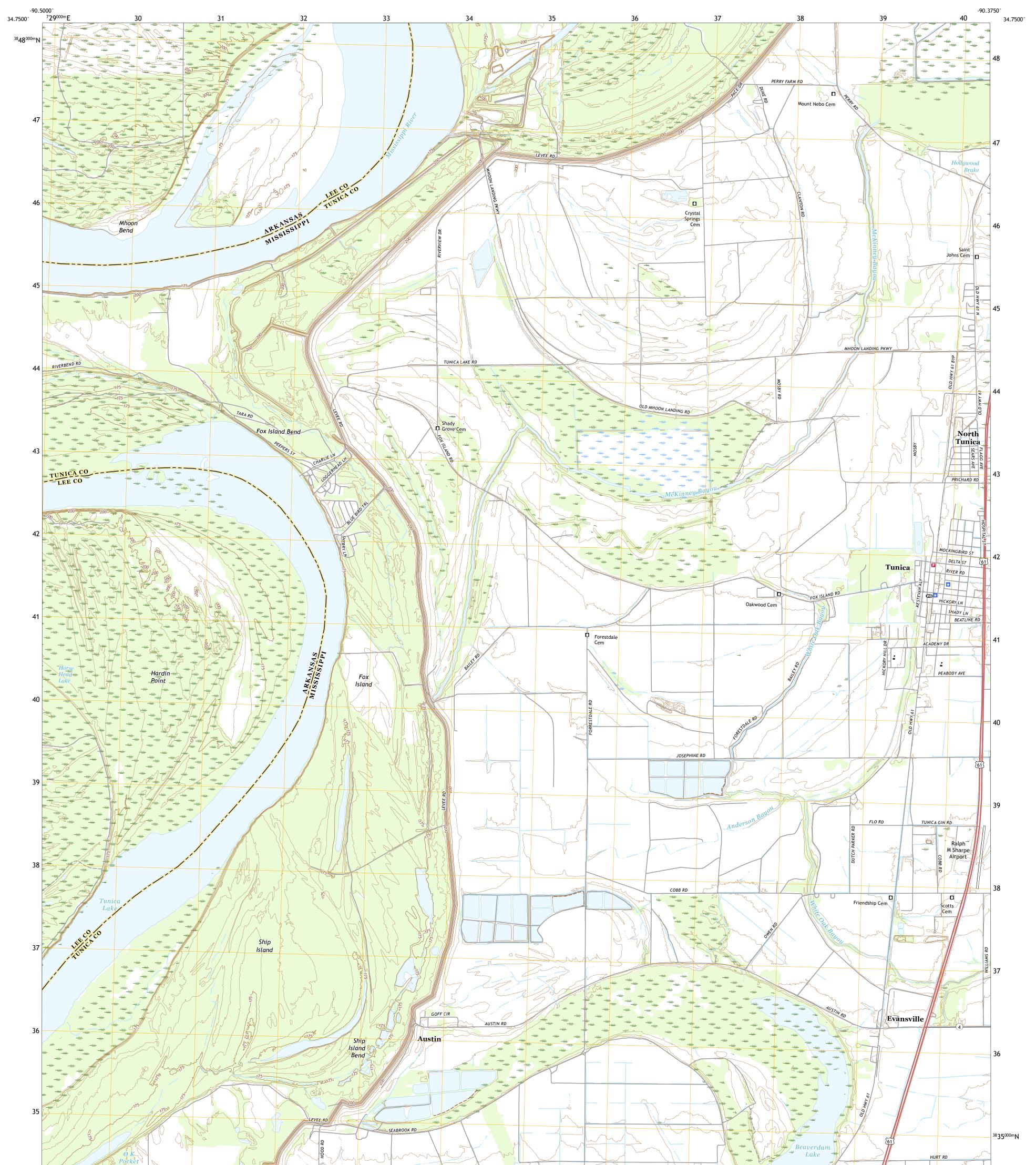



U.S. DEPARTMENT OF THE INTERIOR U.S. GEOLOGICAL SURVEY



TUNICA QUADRANGLE MISSISSIPPI - ARKANSAS 7.5-MINUTE SERIES

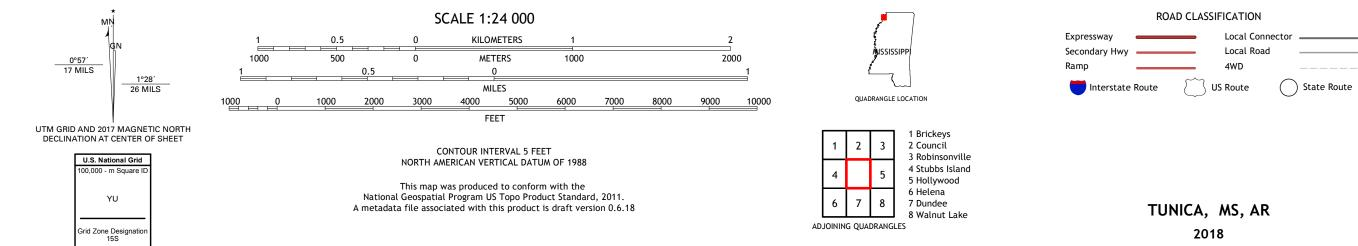




Produced by the United States Geological Survey North American Datum of 1983 (NAD83) World Geodetic System of 1984 (WGS84). Projection and 1 000-meter grid:Universal Transverse Mercator, Zone 15S This map is not a legal document. Boundaries may be generalized for this map scale. Private lands within government reservations may not be shown. Obtain permission before entering private lands.

Imagery.... Roads..... Names.....NAIP, August 2015 - July 2016 U.S. Census Bureau, 2017GNIS, 1980 - 2016
 Public Land Survey System
 System

 Wetlands
 FWS
 National
 Wetlands
 Inventory
 1975
 1976



NSN. 7 6 4 3 0 1 6 3 7 5 5 0 0 NGA REF NO. US GS X 2 4 K 4 5 9 2 1
