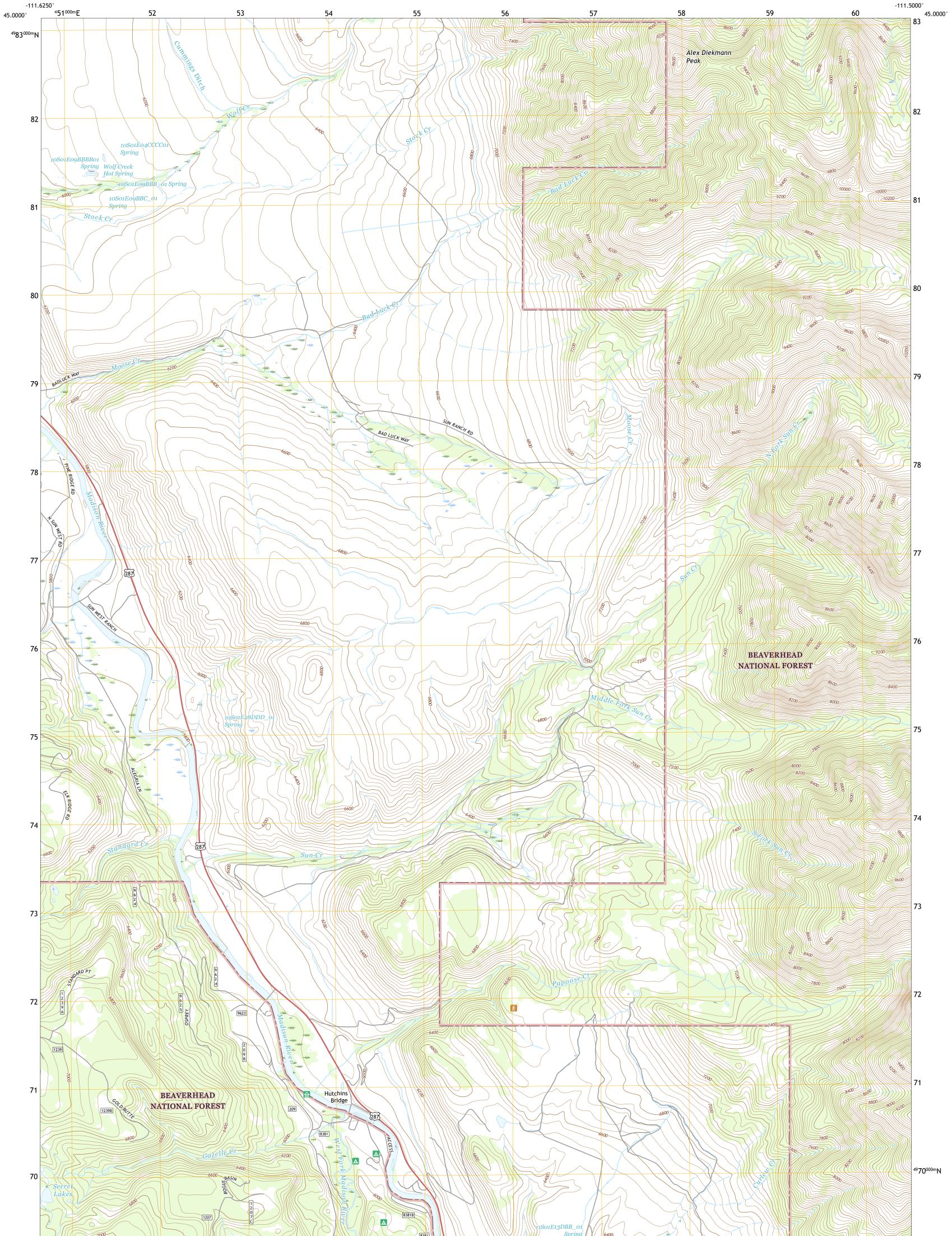




RULES SERVICE

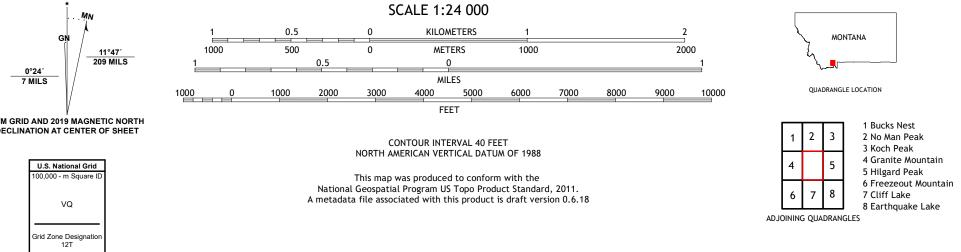
BAD LUCK CREEK QUADRANGLE MONTANA - MADISON COUNTY 7.5-MINUTE SERIES

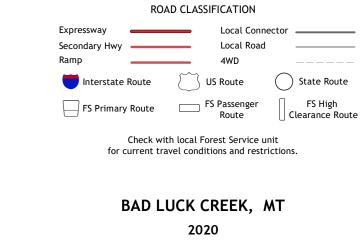




Produced by the United States Geological Survey North American Datum of 1983 (NAD83) World Geodetic System of 1984 (WGS84). Projection and 1 000-meter grid:Universal Transverse Mercator, Zone 12T This map is not a legal document. Boundaries may be generalized for this map scale. Private lands within government reservations may not be shown. Obtain permission before entering private lands.

Imagery			NAIF	, September	2015 - Januar	y 2016	
Roads							UTM
Roads within	US Fores	t Service	Lands		FSTopo	Data	DEC
		with lim	ited Fores	t Service up	dates, 2013	- 2017	
Names					GNIS, 1980 ·	2019	
Hydrography		Nationa	al Hydrog	raphy Datas	et, 1899 -	2020	
Contours			National	Elevation	Dataset,	2001	
Boundaries	Multiple	sources;	see	metadata	a file	2015	
Public Land	Survey Sys	tem			BLM,	2018	
Wetlands	FWS N	National W	etlands/	Inventory	1980 -	2000	





NSN. 7643016375656 NGA REF NO. US GS X 24 K 4 2 7 8 0