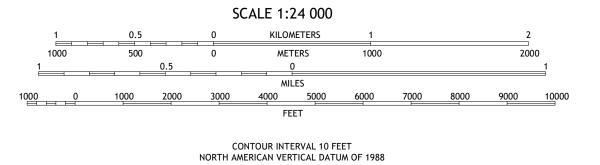


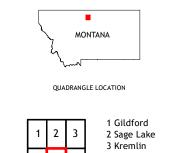


WU

Grid Zone Designation



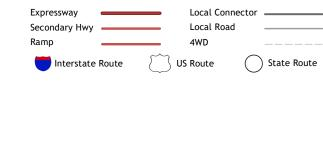
This map was produced to conform with the National Geospatial Program US Topo Product Standard, 2011. A metadata file associated with this product is draft version 0.6.18



ADJOINING QUADRANGLES

4 Fourteenmile Coulee NE 5 Bailey Reservoir

6 Fourteenmile Coulee SE
7 Lonesome Lake
8 Box Elder



ROAD CLASSIFICATION