


48.3750°

-106.3750°

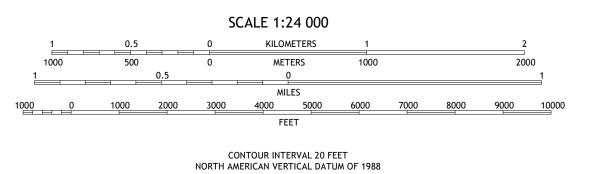


DP

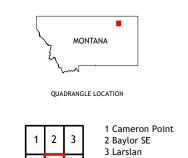
CP

Grid Zone Designation 13U

CP 00 DP



This map was produced to conform with the National Geospatial Program US Topo Product Standard, 2011. A metadata file associated with this product is draft version 0.6.18



ADJOINING QUADRANGLES

4 Lookout 5 Spring Valley West

6 Uhlan Coulee 7 Sargent Creek

8 Spring Creek SW



-106.2500° 48.3750°