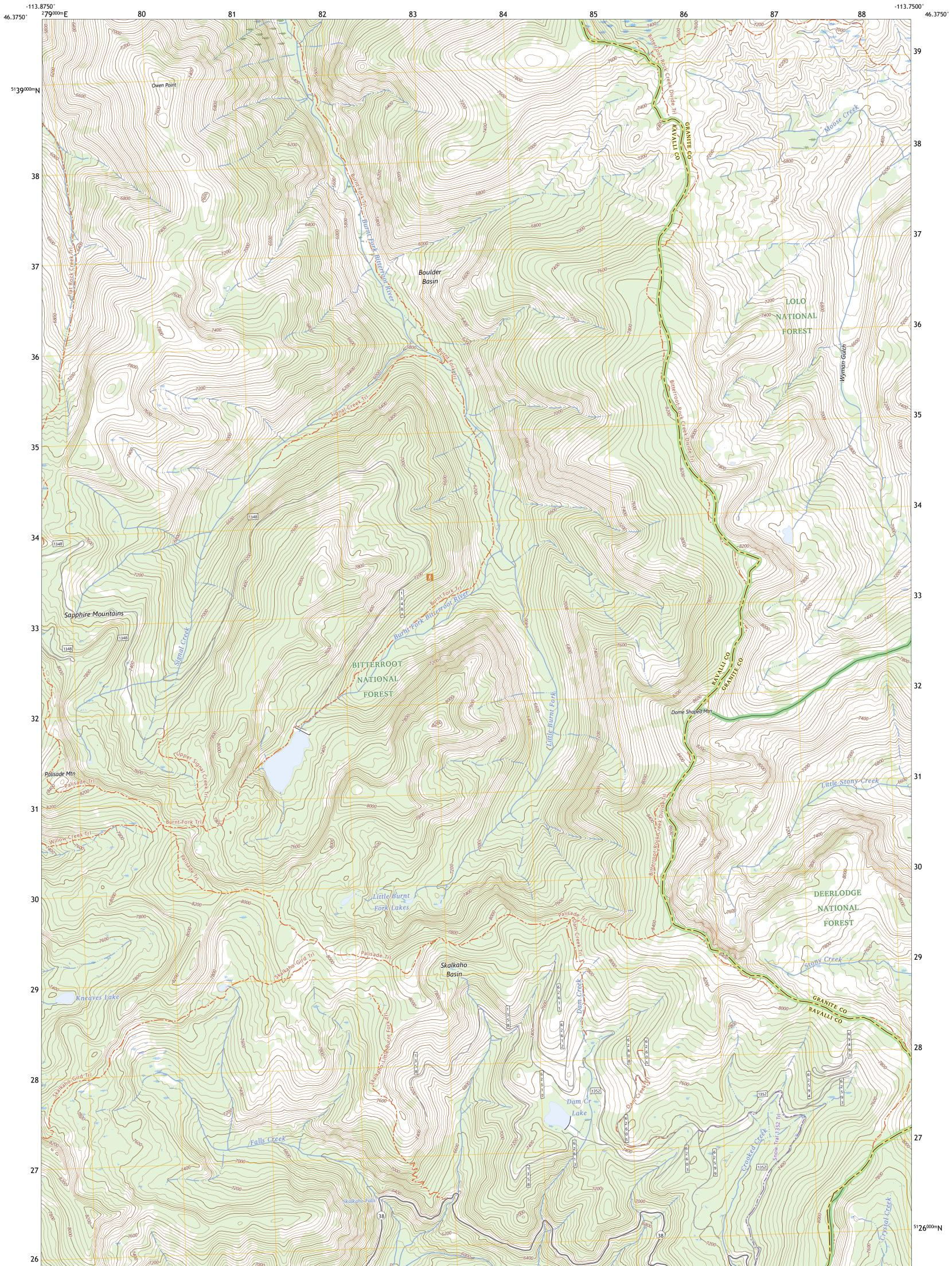




TUREST SERVICE

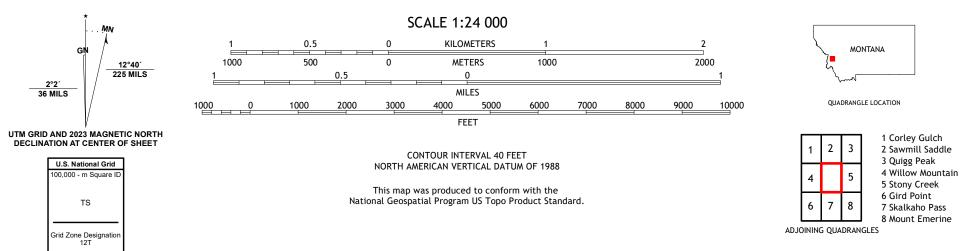
BURNT FORK LAKE QUADRANGLE MONTANA 7.5-MINUTE SERIES

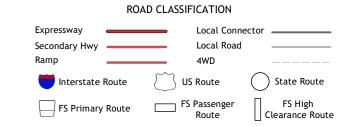


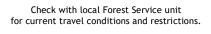


Produced by the United States Geological Survey North American Datum of 1983 (NAD83) World Geodetic System of 1984 (WGS84). Projection and 1 000-meter grid:Universal Transverse Mercator, Zone 12T This map is not a legal document. Boundaries may be generalized for this map scale. Private lands within government reservations may not be shown. Obtain permission before entering private lands.

Imagery......NAIP, October 2017 - January 2018 Roads.....U.S. Census Bureau, Not Available Roads within US Forest Service Lands.......FSTopo Data with limited Forest Service updates, 2013 Names......GNIS, 1980 - 2021 Hydrography.....National Hydrography Dataset, 2002 - 2022 Contours.....Multiple sources; see metadata file 2017 - 2022 Public Land Survey System......BLM, 2018 Wetlands.....FWS National Wetlands Inventory Not Available









NSN. 7 6 4 3 0 1 6 3 7 5 9 6 7 NGA REF NO.U S G S X 2 4 K 6 3 4 4