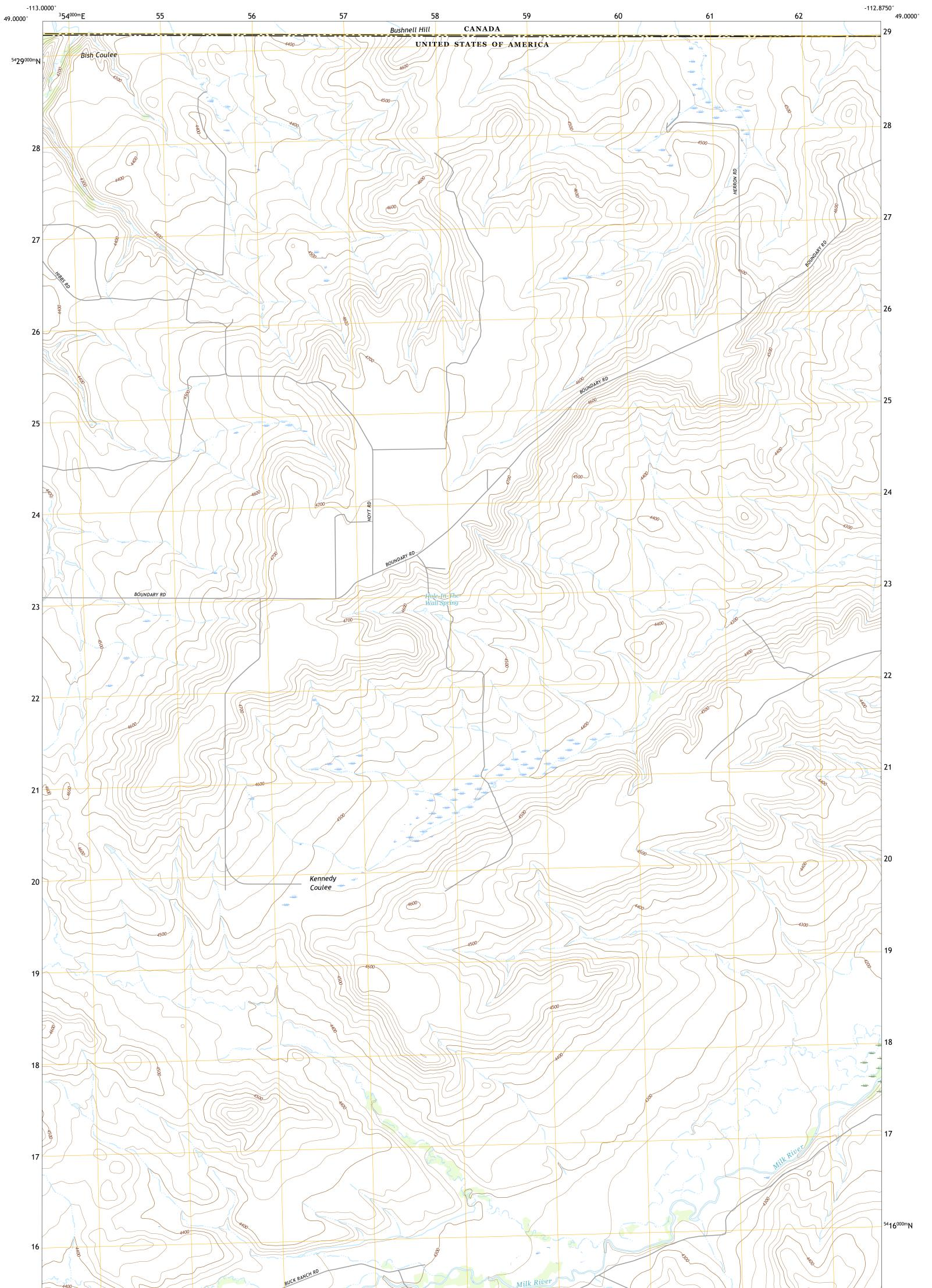
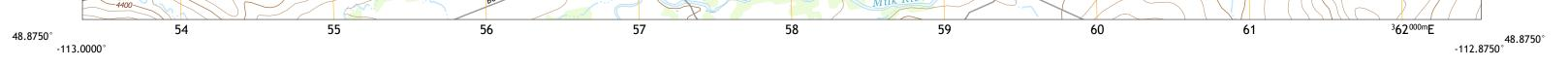


U.S. GEOLOGICAL SURVEY

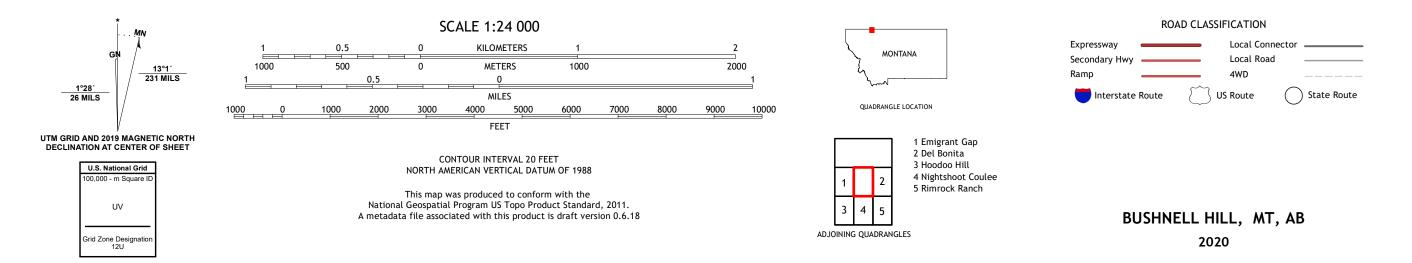
The National Map US Topo

BUSHNELL HILL QUADRANGLE MONTANA - GLACIER COUNTY 7.5-MINUTE SERIES





Produced by the United States Geological Survey North American Datum of 1983 (NAD83) World Geodetic System of 1984 (WGS84). Projection and 1 000-meter grid:Universal Transverse Mercator, Zone 12U This map is not a legal document. Boundaries may be generalized for this map scale. Private lands within government reservations may not be shown. Obtain permission before entering private lands.



NSN. 7643016375962 NGA REF NO. US GS X 24 K 6431